


Spelthorne Borough Council

Climate Change

Supplementary Planning Document





| CONTENTS



1.0	OVERVIEW	4
	What causes climate change?	5
	What effect is climate change having (and will have)?	3
	The Planning System and Climate Change	3
	The Role of the Climate Change SPD	8
	Other Supporting Policy	9
	How to use this guidance	10
	Key Definitions	11
2.0	CORE THEMES	12
	Energy	14
	Transport	21
	Materials, Construction and Waste	27
	Green Infrastructure	30
	Water	33
	Space & Place Design	37
3.0	IN PRACTICE	3
	The Neighbourhood	39
	The Street	46
	The Building	54
4.0	SUBMITTING YOUR APPLICATION	6
	Using the checklists	62
	Additional documents required	63
	What to expect from SBC	63
APPEN	IDICES	
	APPENDIX A - CHECKLISTS	64

1.0 OVERVIEW

1.1 Human-induced climate change is the most pressing and complex challenge of the 21st century. The UN's International Panel on Climate Change (IPCC)'s 2023 report states:

"Human activities, principally through emissions of greenhouse gases, have unequivocally caused global warming, with global surface temperature reaching 1.1°C above 1850-1900 in 2011-2020."

"Widespread and rapid changes in the atmosphere, ocean, cryosphere and biosphere have occurred. Human-caused climate change is already affecting many weather and climate extremes in every region across the globe."

"Some future changes are unavoidable and/or irreversible but can be limited by deep, rapid and sustained global greenhouse gas emissions reduction ... Limiting human-caused global warming requires net zero CO2 emissions."

- 1.2 We must all play our part in tackling this emergency. To do so requires examining many aspects of how we live, including how we develop and manage the buildings, places and spaces around us.
- 1.3 Although the UK Government has committed to Net Zero Carbon at a national level by 2050, through the Climate Change Act, Spelthorne Borough Council (SBC) has declared a climate emergency, with an ambition of achieving Net Zero carbon status by 2030. This is supported by Spelthorne's Climate Change Strategy 2022-2030.
- 1.4 This Supplementary Planning Document (SPD) sets out how new development in Spelthorne Borough, that is controlled through the planning system, can play its part in reducing the effects of climate change, and in adapting successfully and resiliently to a changing climate. This SPD and the associated Core Strategy policy that it relates to is a key part of the Council's efforts to implement the strategy and achieve the overall Net Zero goal.

- 1.5 The changes we need to make to how and what we build and develop are more than just about avoiding a long-term future of extreme climate change. When considered as a fundamental part of the design of places, they can enhance our quality of life by:
 - Making our homes and buildings more efficient, and cheaper to run
 - Reducing travel costs by making it easier and more convenient to walk and cycle in our daily lives
 - Encouraging daily physical activity and healthy places
 - Ensuring nature has space to thrive in our towns and open spaces
 - Enabling contact with nature for people, which has been shown to improve our mental health and wellbeing
 - Improving air quality, road safety and reducing noise through more use of active travel, clean public transport and electric vehicles
 - Preserving our valued open spaces and countryside through more compact and better-located development
 - Creating places that are more socially equitable and prosperous for the long-term

1.6 These objectives align strongly with SBC's corporate objectives as a council, as expressed in the SBC Corporate Plan 2021-23 and is supported by national guidance such as the National Design Guide, the Department for Transport's Gear Change strategy, and Sport England's Active Design guidance (supported by Active Travel England and Office for Health Improvement and Disparities).

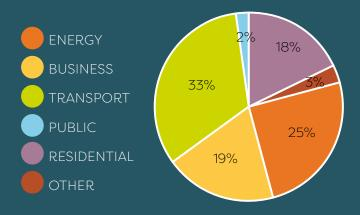


FIGURE 1: UK CARBON EMISSIONS BY SECTOR, 2022 - PROVISIONAL (DEPT FOR ENERGY SECURITY & NET ZERO, OFFICE FOR NATIONAL STATISTICS)


What causes climate change?

- 1.7 The immense amount of greenhouse gases humans have released into the atmosphere are causing our climate to change. The burning of fossil fuels, releasing greenhouse gases, has increased the amount of heat from the sun trapped in our atmosphere.
- cause of human-induced climate change, are emitted from the burning of fossil fuels such as oil, gas, petrol and diesel to generate energy, in both electricity generation plants and in vehicle engines. Because energy use is fundamental to our modern economy and way of life, this means that tackling climate change requires action that needs to be taken in a range of areas, not least in development and construction. Considerable amounts of energy consumed are also wasted through inefficiency.
- (shown in Figure 1) show that 25% of the UK's emissions were from the supply of energy (electricity), 33% from transport (internal combustion engines), 18% from residential (primarily gas or oil boilers), and the remaining 24% made up of business, public sector, industrial processes and other processes.
- 1.10 In each of these sectors there is a challenge to reduce carbon emissions, by making our use of energy more efficient and less wasteful and moving away from energy sources that emit carbon towards clean, renewable generation.
- 1.11 Our electricity grid is moving rapidly towards clean, zero-carbon energy, and as a result, there is much focus on electrification of sectors as a core approach. This should also be accompanied by energy efficiency measures to ensure that the transition can happen successfully.

What effect is climate change having (and will have)?

- 1.12 Climate change is changing weather patterns across the world. Greenhouse gases, of which the most prevalent is carbon dioxide, trap heat and increase the average global temperature in the air, oceans and land, meaning that established patterns of weather are disrupted. This is leading to more extreme weather than we are used to, such as extended heatwaves, heavy rainfall events and storms, and higher rainfall or extreme cold weather in winter.
- 1.13 These have an effect on humans, through changes to agriculture, damage to property or even loss of life, as well as a reduction in overall quality of life. Recent years have shown that such events, which are becoming more likely, can inflict severe economic damage on areas affected.

1.14 An overall warming climate is also leading to changes in the ecosystems around us, as species that rely on certain temperatures, weather patterns and other climate-related signals have to adapt or lose their habitats. It means that the UK is seeing different species move in (as well as losing other native species). This can disrupt delicate ecosystems where many species rely on each other to survive and thrive.



The Planning System and Climate Change

- 1.15 The built environment, in its construction, operation and the effect it has on our behaviours, is a major contributor towards the carbon emissions that are causing global climate change. The planning system therefore has a major role in ensuring that new development is of the highest environmental standards, helping the UK move towards its national target of Net Zero carbon emissions by 2050.
- 1.16 Research has shown that the location, density¹ and connectivity of new development has a substantial effect on anticipated lifetime carbon emissions of a place. Higher density urban locations can have more sustainable transport choices and local facilities. They can have around 1/3 of the emissions of development in rural or isolated areas, which are dependent on cars².

- 1.17 Healthy habitats sequester carbon, removing it from the atmosphere and storing it away. Land can be used to either remove carbon from the atmosphere with woodland or wetland habitats, or to generate clean energy through solar or wind power. This must be balanced against other benefits of woodland and habitat restoration.
- 1.18 Individual buildings, primarily through how they are heated, cooled and ventilated, make a major contribution towards emissions in their operation, especially buildings with poor insulation, carbon-emitting heat sources or design that contributes to overheating in the summer. Buildings consume considerable amounts of 'embodied' carbon as

- part of being built, in the materials (e.g. concrete, brick and cement) and methods of construction used. Cement and concrete are particularly carbon intensive, due to the chemical processes involved in their production.
- 1.19 The changes that climate change is already making to our weather patterns also affects the built and natural environment, and how we use it. More extreme weather events can cause flash flooding, overheat homes, or make the public realm unusable due to excessive heat, exacerbated by the urban heat island effect. The planning system has a role in helping to ensure that the spaces and places we create now are adapted and resilient to this future.
- changes that could occur in the future.
 There is already strong evidence of changing lifestyles and attitudes around these issues. The COVID-19 pandemic has also caused a rethink in how people view and interact with their local neighbourhood, the quality of the environment, and its overall sustainability.

¹Lee, Sungwon and Bumsoo Lee. 2014. The influence of urban form on GHG emissions in the U.S. household sector. Energy Policy 68: 534-549.

²Source: Greater Cambridge Local Plan - Strategic spatial options appraisal: implications for carbon emissions. Scenario shown implementing zero-carbon policies for new buildings, in line with RIBA/LETI guidance and Future Homes Standard

Role of the Climate Change SPD

1.21 This SPD has been prepared to build upon and provide more detailed guidance to applicants on how to implement SBC's Core Strategy strategic policy SP 'Climate Change and Transport' of SBC's Core Strategy (2009). The policy states:

Policy [SP7] seeks to reduce climate change effects by:

- a) promoting inclusion for renewable energy, energy conservation and waste management in new and existing developments
- b) development reduces the need to travel and encourages alternatives to car use
- c) encourage non car-based travel,
- d) promoting the efficient use and conservation of water resources,
- e) promoting measures to reduce flooding and the risks from flooding,
- f) supporting measures to enhance and manage Staines' role as a public transport interchange.

1.22 Supporting this strategic policy are three implementation policies:

Policy CC1: Renewable Energy, Energy Conservation and Sustainable Construction. Policy requires residential development of one or more dwellings and other development involving new building or extensions exceeding 100m2 to: optimise design, layout and orientation of development to minimise energy use, and include measures to provide at least 10% of the development's energy demand from on-site renewable energy sources unless it can be shown that it would seriously threaten the viability of the development. Encouraging renewable energy equipment installation, sustainable construction materials, encouraging developments to attain high energy efficiency rates e.g. BREEAM 'very good'.

Policy CC2: Sustainable Travel. The Council will seek to secure more sustainable travel patterns. Staines public transport interchange, development to be accessible by non-car means, site specific travel plans for major developments.

Policy CC3: Parking Provision. This policy details that the Council will require the provision of sufficient, safe, weatherproof, convenient and secure cycle parking within developments to assist in promoting cycle use.

1.23 SBC's Pre-Submission Local Plan to 2039 was published for consultation in June 2022 and submitted for examination in Nov 2022, with a new policy PS1 on climate change, which in due course will replace the Core Strategy (2009). This SPD has been designed so that when this updated policy comes into force, upon adoption of the Local Plan, it will be updated with relevant references and necessary changes but the core principles and guidance on implementation will remain the same, giving applicants certainty even as the underlying policy framework may change.

will need to demonstrate how they have considered the guidance in this SPD as part of their design, and how they have satisfied the policy requirements. To support this, SBC's validation requirements for material submitted with different types of application has been updated to require this information. This guidance provides checklists and templates for applicants to submit along with their proposals to make this process easier. These are detailed in 'How to use this guidance' below, and in the final chapter 'Submitting your application'.

This SPD is a material consideration in decision making, meaning that whether or not a development scheme has taken into account this guidance, and demonstrated how it has done so, will be taken into account when determining the planning application.

Other supporting policy

- 1.25 Along with SBC's planning policy, a number of other key documents support action on climate change within the built environment, and have informed this SPD:
 - The National Planning Policy Framework (2021)
 - Surrey County Council Transport Plan and supporting Local Cycling and Walking Infrastructure Plans (LCWIPs)
 - Spelthorne Borough Council Climate Change Strategy (2022-2030)
 - Surrey County Council Climate
 Change Strategy (2020)

MAJOR APPLICATIONS: DEMONSTRATING SUSTAINABILITY

For major applications, demonstrating how you have addressed this guidance may be facilitated through industryaccepted metrics and certifications. Where these are available they are set out at the end of each Theme. These are not SBC policy requirements but are suggested approaches.



How to use this guidance

- 1.26 This document is intended to be a practical guide to achieving Spelthorne's climate change objectives through the planning system. It is set out in three key parts:
 - Core Themes: the key principles of design that underpin the six themes of this document: Energy; Transport; Materials, Construction and Waste; Green Infrastructure; Water; and Space and Place Design.
 - In Practice: demonstration of how the principles can be implemented in practice at a range of scales: The Neighbourhood; The Street and The Building.
 - Preparing your Application: what materials you need to submit with your planning application to demonstrate you have considered climate change issues, with checklists for householder, minor and major applications.
- development planning applications, the flowchart below sets out how this document should be used for different types of development, the key sections that should be consulted, and what should be submitted with your planning application.

1.28 For specialist applications that are outside the scope of this guidance, it is recommended that SBC is consulted on relevant requirements through a pre-application process.

FIGURE 2: GUIDANCE TABLE **HOW TO USE THIS GUIDANCE** Homeowner Minor Development **Major Development** What are you applying for? MITIGATION <-----> ADAPTATION Materials, Space & Construction Infrastructure Transport Place Understand the Water Eneray Design principles of the **Core Themes** The Neighbourhood p38 Creating sustainable places at larger scales The Street p46 Look at relevant Public realm, mixed-use 'In Practice' and commercial developments sections of the Yes for The Building p54 auidance full/reserved Detailed design measures for matters efficient and resilient buildings applications Homeowner Minor Applications Major Applications Minor Applicat Checklist p72 Checklist p64 Checklist p80 Design & Access Design & Access Design & Access Statement Statement Statement Additional documents, Use the checklists Other documents see p63 may be required and auidance to inform your design Certain applications may need additional materials Submit the right submitting, in line with SBC materials with your validation requirements. application to document and justify your approach

Key Definitions

1.29 Many terms are used in the field of climate change and carbon emissions may not be familiar or can be used in different ways. The following table provides definitions for the terms used most frequently in this SPD.

Term	Definition
Greenhouse Gases	Gases, both emitted natural and by human activity, that when accumulated in the atmosphere trap heat from the sun. A natural level of greenhouse gases keeps the planet with a stable climate and prevents all the sun's energy from escaping into space. A rising and unnatural level causes a runaway 'greenhouse effect', where too much heat is trapped.
Carbon / CO2e	The main human-emitted greenhouse gas is carbon dioxide (CO ₂), although others such as methane (CH ₄) exist, which are less prevalent but often trap more heat. Collectively, they are measured by their equivalent warming effect to carbon dioxide, CO2 equivalent, to ensure consistency of measurement. Carbon dioxide emissions are primarily due to the burning of fossil fuels such as oil, gas, petrol and diesel for energy, in both electricity generation plants and in vehicle engines.
Net Zero / Carbon Neutral	A project, entity or building that balances any carbon emissions with equivalent carbon removal from the atmosphere, or does not emit any carbon emissions at all. This term should be used carefully and when used, it should be clearly stated whether it is a 'whole life carbon' net, and what scope of emissions it considers. (see definitions below)
Operational Carbon	The carbon emissions generated by a building or piece of infrastructure in its normal operation and maintenance. Typically this concerns 'regulated' energy (see below).
Upfront / Embodied Carbon	The carbon emissions generated during a building or piece of infrastructure's construction, for example through the choice of materials, production of concrete and cement, construction vehicles, and other activities generated by the one-off act of construction.
Whole life carbon	The combined sum of operational carbon and embodied carbon for a building, measured over its whole design life span.
Regulated Energy	Energy consumed by a building, associated with fixed installations for heating, hot water, cooling, ventilation, and lighting systems.
Unregulated Energy	Energy consumed by a building that is outside of the scope of Building Regulations, e.g. energy associated with equipment such as fridges, washing machines, TVs, computers, lifts, and cooking.
Scope 1/2/3	In order to take action to reduce emissions, scopes of emissions help understand and measure where they're sourced. They are the level of emissions considered or accounted for by a single entity, project or building. Scope 1: emissions from sources owned or controlled directly - for example from burning petrol or diesel in a fleet of vehicles, or from heating a building through gas. Scope 2: emissions caused indirectly and from where the energy purchased and used is produced. For example, the emissions caused when generating the electricity used in a building. Scope 3: emissions, including all indirect emissions which are not included in scope 2. It encompasses emissions that a building or entity is indirectly responsible for up and down its supply chain.
Offsetting	An approach to achieving Net Zero carbon emissions, by creating new natural habitats or employing other methods that will remove carbon emissions from the atmosphere, offsetting residual emissions that cannot be reduced by other means.

2.0 CORE THEMES



- 2.1 Designing and planning for climate change has two aspects:
 - Mitigation: reducing or eliminating carbon emissions from development, homes, transport, buildings and the lives we lead, so that Spelthorne plays its part in reducing climate change overall
 - Adaptation: anticipating what a changing climate will mean for the built and natural environment, and designing to meet these changes and challenges
- 2.2 Mitigating and adapting for climate change covers many fields and requires a co-ordinated approach that goes beyond energy efficiency measures and should be a fundamental part of all design and planning.
- 2.3 This document sets out how mitigating and adapting for climate change in development proposals can be achieved, across six core themes as follows:

2.4 The themes are arranged on a sliding scale from Mitigation through to Adaptation (anticipating what a changing climate will mean for the built and natural environment, and designing to manage these changes). Where a theme is closer to Mitigation, it means that reduction in carbon emissions is the largest part of the measures recommended or required. Where a theme is closer to Adaptation, it means that theme deals more with the likely effects of climate change.

- 2.5 This chapter sets out core design principles for each theme, which should be used to guide the design process and will help assess how development proposals have considered climate change and whether this is shown in the planning application. Guidance and examples of how best to implement these principles in practice, across a wide range of scales and contexts, is contained in the following chapter 'In Practice'.
- things an applicant for new development should consider when designing their schemes and submitting applications. However they are not exhaustive, and other evidenced and quantified approaches to achieve the same outcomes are encouraged.



FIGURE 3: CORE DESIGN PRINCIPLES

Energy

2.7 The use of energy in the built environment, particularly for heating and cooling in homes and other buildings, is one of the top contributors to carbon emissions in the UK through the burning of fossil fuels. Although the UK electricity generation sector is decarbonising rapidly, existing carbon-emitting uses (such as gas boilers), are still prevalent.

Follow the Energy Hierarchy



FIGURE 4: ENERGY HIERARCHY

- options, the Energy Hierarchy should be used to prioritise and asses them. It sets out a priority approach to assist progress towards a more sustainable energy system, in order of most sustainable (highest immediate impact on emissions) to least. This can help make and justify design decisions that aim to reach Net Zero in the most efficient way.
- **2.9** The Energy Hierarchy is, in the following order:
 - Be lean: use less energy and manage demand during operation through fabric and servicing improvements and the incorporation of measures that actively reduce usage or encourage lower demand
 - 2. Be clean: exploit local energy resources (such as secondary heat) and supply energy efficiently and cleanly by connecting to district heating networks
 - 3. Be green: maximise opportunities for renewable energy by producing (e.g. PV panels), storing (e.g. through batteries) and using renewable energy on-site

- 4. Offsetting of residual emissions through external accredited carbon offsetting schemes
- 2.10 Proposals should demonstrate how they have maximised opportunities at each level of the hierarchy before seeking opportunities further down.

Be lean: Retrofit existing buildings

- 2.11 It is anticipated that 85-90% of the buildings that will be standing in 2050 have already been built, making it imperative that their operational carbon emissions are reduced. This should be undertaken, where possible, through an energy hierarchy approach of fabric-level improvements before maximising opportunities for energy generation, such as photovoltaic (PV) panels. When planning changes to existing buildings, it is therefore important to consider how energy demand could be reduced or the potential for renewable energy generation on site.
- 2.12 Further details on key interventions are set out in 'The Building' in the 'In Practice' chapter.

Be lean: Design buildings to be passively cooled, lit naturally and need minimal heating

2.13 Using energy to heat, cool and light buildings is the largest single source of carbon emissions from the built environment. Much can be achieved in the design of buildings to reduce this need

2.14 Key measures include:

Design buildings considering how the sun could provide heating and light (solar gain). This should consider aspect and how the building will respond throughout the year. Southern elevations should maximise the window area but include either fixed or moveable shades or blinds to cut sunlight in the summer and prevent overheating. East and west elevations should ensure they have moveable shading to cut out the lower sun angles at sunrise and sunset in the summer, but still able to maximise heating at other times of year. Lower floors should have more glazing as they are likely to have reduced incoming light due to surrounding buildings.

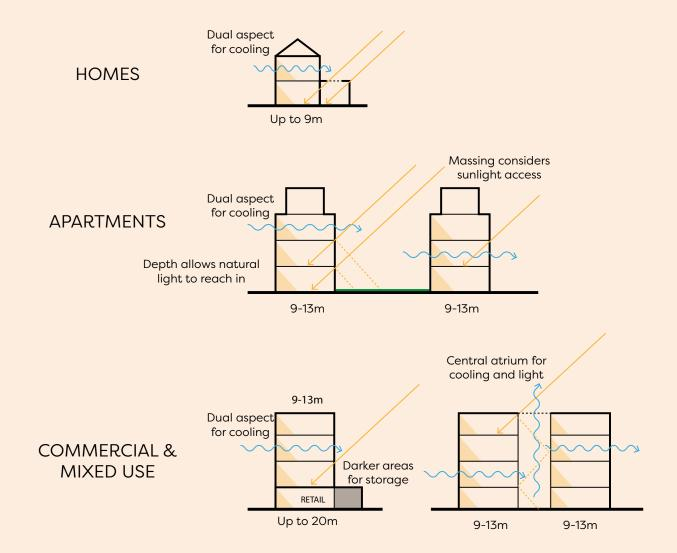


FIGURE 5: DESIGN FOR PASSIVE HEATING AND COOLING FOR DIFFERENT TYPES OF BUILDING

- Building dimensions should allow natural light to reach as much of the interior as possible., Beyond around 4-5m little light reaches an interior from a side window. Use of interior atriums, skylights and light wells can reduce the need for artificial lighting. Light analysis may be needed to demonstrate that internal levels of light are acceptable.
- Building design that creates dual aspect dwellings, where air can flow through from one side to another. This is especially important in the design of apartment buildings.
- For larger buildings, design can encourage natural interior air flow instead of relying on energy-hungry heating, ventilation and airconditioning (HVAC) systems.
- All buildings should be insulated to the highest standards, with high levels of high-performance exterior wall and roof insulation employed. Windows are major locations of heat loss and should be either triple-glazed or have high-performance modern double glazing. Doors and other openings should be well-sealed and insulated to modern standards.

 The exterior form factor of a building (its massing) affects how much of a heated interior is exposed to the outside. Reducing the exterior surface area by simplifying the form factor reduces how much insulation will be needed and how much heat will be lost.









FIGURE 6: PASSIVE COOLING / HEATING PRECEDENTS (BOTTOM LEFT: GREAT KNEIGHTON, CAMBRIDGE: BOTTOM RIGHT: CAMPBELL HEIGHTS, MILTON KEYNES)

Be clean: Connect to heating networks and exploit local heat sources

- 2.15 Developments within existing district heating networks should connect to them or make provision for this to be possible. These centralised sources of heat are more efficient and can be more easily converted to clean energy sources than individual boilers. They are most suitable for denser development, such as apartments.
- 2.16 Waste heat from nearby generators (for example industrial fridges and air-conditioning units) can also be recovered and used within such networks.



FIGURE 7: ENERGY CENTRE AT EDDINGTON, CAMBRIDGE, WHICH REUSES WASTE HEAT FROM SUPERMARKET FRIDGES TO SUPPLY THE LOCAL AREA WITH HEAT, AND IS INTEGRATED BEHIND SURROUNDING HOMES

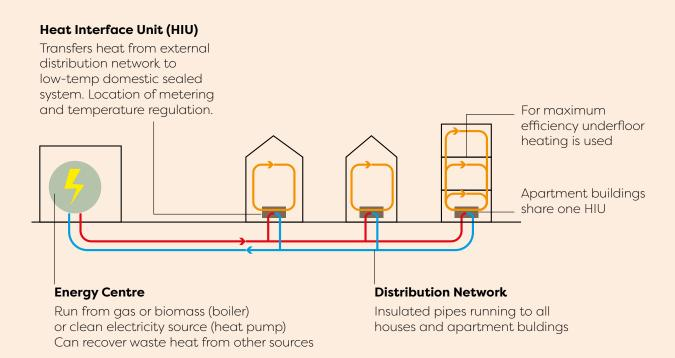


FIGURE 8: HOW HEAT NETWORKS WORK

Be green: Generate and store energy on site

- is typically accomplished through solar panels (photovoltaic or PV panels) on roofs, although other approaches such as wind turbines and solar water heating are also possible. They can provide a significant portion of a home or business's energy needs, and can feed into the electricity grid when they are producing in excess of on-site demand, further offsetting an individual's electricity bill. All major applications must generate at least 10% of demand from on-site renewables
- 2.18 Although solar panel installations will be generally supported, in designated conservation areas or other areas with Article 4 restrictions on permitted development rights there may be some restrictions on the installation of panels on roofs, to preserve a historic street scene or character. In these circumstances SBC should be consulted for advice.

energy can fluctuate depending on weather conditions, so it is possible to store surplus energy for use later when demand is higher. Home or on-site batteries, connected as part of a solar panel installation, can be an effective way of achieving this.









FIGURE 9: ILLUSTRATIVE APPROACHES TO CLEAN ENERGY GENERATION AND STORAGE

Observe standards and obtain accreditation

- 2.20 Building Regulations (part L) sets the legal standards for energy efficiency and consumption measures within new and existing buildings. Beyond this, the Future Homes Standard will uplift part L requirements from 2025. This will require low carbon heating and very high levels of energy efficiency.
- 2.21 Other standards exist for different building types. BREEAM set detailed standards for commercial buildings, and it is expected that such buildings will attain at least 'Very Good' status, with Excellent or Outstanding preferred.
- 2.22 For residential buildings, standards such as Passivhaus exist, demonstrating the very highest levels of energy efficiency in design. Passivhaus principles can be applied to both new and existing buildings.







FIGURE 10: : GOLDSMITH STREET, NORWICH, DEVELOPMENT OF PASSIVHAUS HOMES (MIKHAIL RICHES ARCHITECTS)



Utilising data, monitoring and energy targets

- 2.23 Modern technology can assist building managers and homeowners in understanding the performance of existing buildings and identifying opportunities for improvements. These can include, depending on the type of building:
 - Smart meters for electricity and gas giving real-time information on usage
 - Thermographic surveys to identify heat loss through the external envelope, prioritising where insulation and replacement of windows and doors might best be undertaken
 - Demand-responsive lighting and heating, ventilation and airconditioning (HVAC) systems, based on presence of users
 - Energy Performance Certification (EPCs) to assess key opportunities for performance improvement

- 2.24 Proposals for the retrofit and alteration of existing buildings should endeavour to use such tools to inform their design proposals, addressing the largest opportunities identified through such data.
- 2.25 Where proposals commit to measurable targets in carbon emission reduction (or absolute targets), this must be accompanied by details of how this will be measured and evaluated over time.

Further Reference

2.26 More detailed information on these topics can be found in the following guidance:



LETI Climate Emergency Design Guide



Passivhaus Trust/Etude/Levitt
Bernstein - Passivhaus Design: Easi
Guide



<u>Future Homes Standard</u>



<u>UK Net Zero Carbon Building</u> Standard



RIBA Climate Challenge 2030



<u>Historic England: Energy Efficiency</u> <u>and Historic Buildings</u>

MAJOR APPLICATIONS: DEMONSTRATING SUSTAINABILITY



BREEAM Building Certification



PassivHaus Certification

Transport

2.27 Transport is the largest single source of carbon emissions in the UK by sector, and based on current travel patterns, one of the most difficult to decarbonise. Reducing our dependence on private vehicle transport (primarily petrol or diesel-driven cars), and encouraging walking, cycling and other active travel measures for more of our daily journeys, is the simplest way to reduce transport carbon emissions. This should be supported by wider implementation of Liveable Neighbourhood principles, and comprehensive and convenient public transport for longer-distance journeys.

What is a Liveable Neighbourhood?

Liveable Neighbourhoods are areas of a town or city that are improved to be people-centred and more 'liveable'. Typically, this may involve changes to town centres and surrounding residential areas to improve conditions for walking and cycling and reduce traffic dominance. This may include new pedestrian crossings, a network of good cycle routes, reduced parking provision, redesigned junctions, restrictions on motor traffic in town centres, high streets and residential streets, and wider improvements.

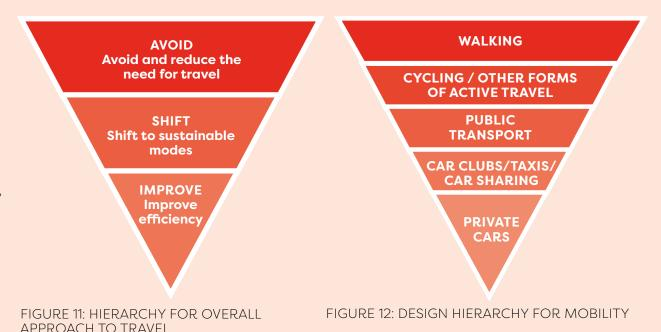
What is active travel?

Active travel is not just walking and cycling. It also includes all physically active ways of getting about, such as wheeling, which covers assistive wheeled mobilities such as wheelchairs, mobility scooters or similar. It can also include pushchairs or buggies for children.

Cycling can mean more than the traditional two wheeled bicycle, as it can also include cargo bikes, electric bikes, hand-powered recumbent bikes, bikes with trailers, tricycles and other pedal-powered transport. A full definition of cycles to consider is set out in the Department for Transport's Local Transport Note (LTN) 1/2014.

Follow the Travel Hierarchies

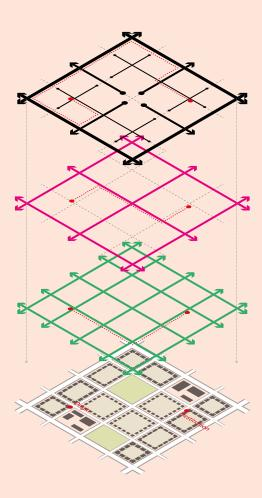
- 2.28 In line with Surrey County Councils Local Transport Plan (LTP4), design proposals should aim to, in the following order:
 - 1. Avoid the need to travel, and reduce distance travelled by improving the efficiency of the land use and transport systems. For example, by locating shops, schools and other regularly used places close to as many homes as possible.
 - 2. Shift to lower energy consumption travel, and more efficient modes: public transport, walking and cycling. For example, by strengthening walking and cycling networks to make them more attractive and quicker to use, and by providing high-frequency, reliable bus services.
 - 3. Improve the energy efficiency of modes, operational efficiency of networks, and reducing vehicle emissions using technology. For example, by prioritising active travel and public transport at junctions, or by supporting electric vehicles through the provision of charging infrastructure.



2.29 When considering the design of places to facilitate movement, design should encourage the most sustainable transport choices, with the lowest carbon emissions per unit travel. This can be done by following a hierarchy of design as set out in the diagram below:

2.30 This hierarchy is set out in Surrey's Local Transport Plan (LTP4). In practice, it means placing the needs and requirements of those users who are higher in the hierarchy (e.g. pedestrians) first, before accommodating the needs of e.g. private vehicles.

Design for 'filtered permeability' and Liveable Neighbourhoods



Cars / Private Vehicles

Through routes limited to main routes to discourage rat-running, create quieter streets, and make walking and cycling more convenient without restricting access.

Emergency vehicles could still be provided access through gaps in the network.

Public Transport

Buses able to run along key streets continuously including through bus gates that create gaps for private vehicles.

Active Travel

Connected and continuous streets for walking and cycling.

- 2.31 Residential areas in cities and towns are often used by through-traffic, which creates noise, pollution and hazards. By reducing the dominance of vehicles, Liveable Neighbourhoods reconsider how street space is reallocated, creating healthier outdoor spaces for everyone to share, as well as vibrant places where people want to dwell and spend money.
- 2.32 To support this, the principle of filtered permeability is that active travel routes should form a continuous and connected grid through streets. Private vehicle movement along the same streets should be less direct, with no-through routes for cars created by design interventions such as street planting, bollards, materials changes or similar, without blocking pedestrians and cyclists. Active travel connections should have good natural surveillance from buildings for safety.
- 2.33 The same principle can be used to support direct public transport routes through communities, which support active travel networks by providing onward connections. Bus connections should be direct and uninterrupted, with the use of bus gates (where buses are allowed through but cars are not) at key locations to provide an advantage over private vehicle traffic.
- 2.34 Modern mobile app navigation has increased the use of side streets as cut-throughs for motor vehicles. Filtered permeability, by removing such through routes for vehicles (but not cyclists or pedestrians) in residential streets, puts traffic back onto main streets, which are designed to be able to accommodate through vehicle movement. This can make smaller, residential streets more attractive, with a better environment, improved air quality and safer for active travel.

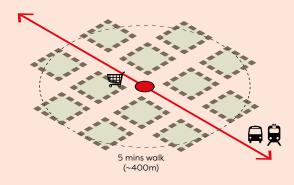
FIGURE 13: GETTING ABOUT BY DIFFERENT MODES OF TRAVEL IN LIVEABLE NEIGHBOURHOODS



Locate development for sustainable travel choices

- 2.35 The location of development has the biggest impact on whether residents and users need to travel (point 1 in the travel hierarchy), and if they do need to travel, the modes and choices available to them. Development should be located close to other destinations, active travel networks and public transport services.
- 2.36 This means that locations such as town centres, public transport corridors and local centres should have higher densities of development and a greater mix of uses and services than less wellconnected areas. This principle is known as 'transit-oriented development'. It means that people in those locations have a choice of services on their doorstep, and a choice of sustainable transport options for longer journeys elsewhere. It also ensures that everyone connected to those locations by active travel and public transport can access a wide variety of services by sustainable means.

2.37 When masterplanning larger sites, mixed uses and higher densities should be located close to sustainable transport choices and active travel routes

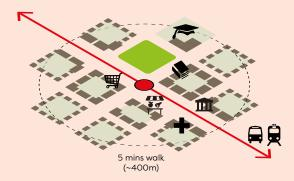


Low Density Housing



People within 5 mins walk of public transport

> Facilities close to public transport



Mix of uses and concentrating development near public transport



People within 5 mins walk of public transport



Facilities close to public transport

FIGURE 14: LOCATING DENSITY, FACILITIES AND DEVELOPMENT NEAR TO PUBLIC TRANSPORT

Provide infrastructure for sustainable transport











- 2.38 Many vehicles are now being electrified.

 This change requires a rethink in the infrastructure provided to power vehicles, moving from fuel filling stations towards charging points. Electric charging points for cars and e-bikes should be provided where possible. Car parks and areas of parking within local and town centres should include public charging points.
- 2.39 All buildings should ensure that active travel is the easiest choice for most journeys, with secure and convenient cycle parking that is easier to use than getting in the car. Secure visitor cycle parking in the public realm should be in prominent locations and close to entrances of buildings.



FIGURE 16: DESIGN PRINCIPLES FOR EFFECTIVE SUSTAINABLE TRAVEL MOBILITY HUBS

2.40 Where different sustainable modes of travel interchange (e.g. between walking/cycling and bus, two different bus routes, or rail/bus), consideration should be given to providing a mobility hub. These should provide:

Transport

- A clear and simple interchange between modes
- Secure cycle storage
- Safe pedestrian movement and crossings
- Covered, safe waiting areas
- Real-time travel information
- 6 Supporting shops and facilities

2.41 Mobility hubs should also integrate other transport choices, such as car clubs, licensed e-scooter and e-bike hire, and EV charging points.

Further Reference

- 2.42 More detailed information on these topics can be found in the following guidance:
 - RTPI: Net Zero Transport
- TCPA: The 20 Minute Neighbourhood Guide
- Surrey Local Transport Plan 4
- Local Cycling & Walking Infrastructure Plans (LCWIPs)
- Surrey Bus Service Improvement Plan
- Active Design (Sport England, Active Travel England and Office for Health Improvement and Disparities)
- Healthy Streets for Surrey Design Guide
- Surrey Electric Vehicle Parking
 Guidance in New Developments

Materials, Construction & Waste

Materials, Construction & Waste

2.43 The construction industry is responsible for around 20% of emissions from the built environment³. This is primarily through the sourcing and production of materials such as cement, concrete, glass, steel and aluminium, and direct emissions from vehicles and equipment used in the construction process. New materials and construction approaches have the potential to reduce this, and using a whole life carbon methodology can assess the climate change impact of new development versus improvements to existing buildings.

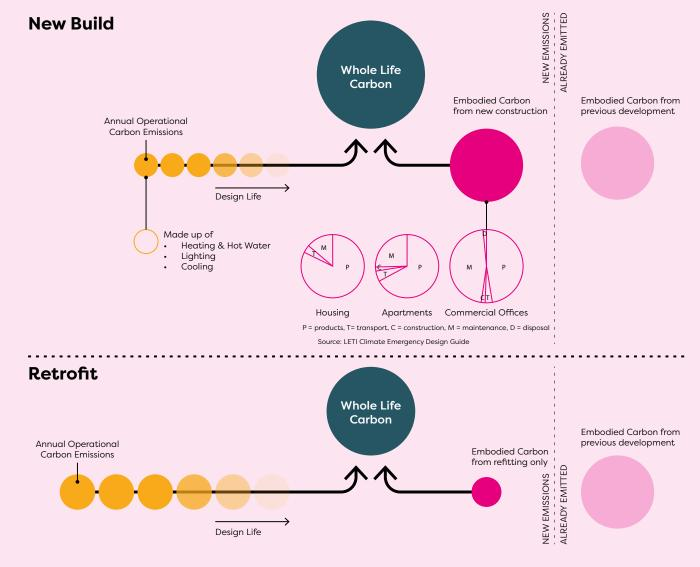
MAJOR APPLICATIONS: DEMONSTRATING SUSTAINABILITY



RICS Whole Life Carbon Assessment

FIGURE 17: WHOLE LIFE CARBON CONSIDERATIONS FOR NEW BUILD AND RETROFIT DEVELOPMENT OPTIONS

Undertake a Whole Life Carbon Assessment



Materials, Construction & Waste

- 2.44 'Embodied carbon' is the emissions produced during the construction of a building. It is a 'one-off' cost and is the result of materials production (such as concrete), energy for machinery and fuel used by construction and delivery vehicles.
- 2.45 Although a new building may be more operationally efficient than an old building, this may be offset by the emissions generated in its construction, leading to an overall increase when considered as lifetime or whole life carbon emissions
 - Whole Life Carbon = embodied carbon + (operational carbon x years of operation)
- 2.46 It is important to assess whole life carbon when considering development projects if there is an alternative scheme available that would, for instance, re-use an existing building. It is often the case that refitting and adapting existing buildings has lower whole life emissions. Before considering new construction, it is important to consider through such analysis whether retrofit of an existing building would be feasible or would result in higher whole life carbon emissions compared to new-build.

Follow the Construction Hierarchy

2.47 The whole-life carbon approach underpins a hierarchy of construction that should be considered early in the design process:

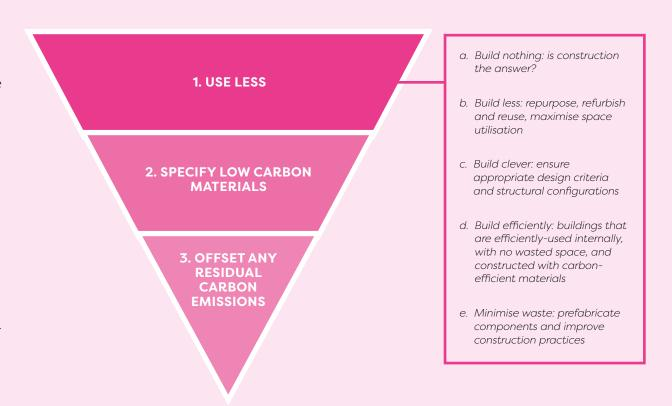


FIGURE 18: CONSTRUCTION HIERARCHY

Use low-carbon construction materials

- 2.48 If a new building or new construction is necessary, it is essential to consider the carbon emissions embodied within materials used. either through their sourcing, mining, or creation (e.g. concrete). Each material should be chosen only where it is the best at performing the function it is required to perform with the lowest whole life carbon impact. It may be that higher embodied carbon materials are chosen due to their roles in reducing operational carbon over a building's lifetime.
- 2.49 As a preference, locally-sourced or reclaimed materials should be used. Materials chosen should also prioritise potential for recycling and reuse, to ensure that in the future the embodied carbon impact of their reuse is as close to zero as possible.
- 2.50 Low carbon materials include (in this order) softwood timber, cross-laminated timber, stone and brick. These are also able to be re-used. and recycled - see figure 19.
- 2.51 Higher carbon materials include (highest first) aluminium, steel, glass and concrete. Glass and concrete are usually unable to be reused, and steel and aluminium typically require energyintensive recycling and transformation processes before reuse

FIGURE 19: RELATIVE EMBODIED CARBON OF DIFFERENT **CONSTRUCTION MATERIALS**

Materials, Construction & Waste

climate ALUMINIUM HIGH CARBON

STEEL

GLASS

CONCRETE

BRICK

STONE

CROSS -

LAMINATED

TIMBER

SOFTWOOD

TIMBER

CARBON EMISSIONS IN PRODUCTION

POTENTIALLY CARBON NEGATIVE

Choose appropriate materials for a changing

- 2.52 Extreme weather events such as high temperatures or intense rainfall will demand a new approach to material selection. Materials with a high specific heat capacity can smooth out variations in temperature internally and provide effective insulation, retaining heat in the winter and taking longer to heat up in the summer. This must be balanced against their tendency to re-radiate heat, which could create unpleasant microclimate effects in prolonged periods of hotter weather.
- 2.53 Permeable materials for the public realm and landscaped spaces can reduce the effects of intensive rainfall events. This can include permeable paving or green materials for new driveways and other hard landscaped areas. See 'Water' on page 33 for more information.

Further Reference

2.54 More detailed information on these topics can be found in the following guidance:



UK Green Building Council: The Retrofit Playbook



ETI Climate Emergency Design Guide



UK Green Building Council Net Zero Carbon Buildings Framework

Green Infrastructure

Green Infrastructure

2.55 Vegetation, planting, trees, green open spaces and natural habitats are a vital tool in mitigating climate change, and in ensuring that our places remain habitable in extreme weather. Together they are known as green infrastructure.

What is biodiversity net gain?

Biodiversity net gain (BNG) is an approach to development, and/or land management, that aims to leave the natural environment in a measurably better state than it was beforehand. Biodiversity net gain delivers measurable improvements for biodiversity by creating or enhancing habitats in association with development. Biodiversity net gain can be achieved on-site, off-site or through a combination of on-site and off-site measures.

Under the Environment Act 2021, all planning permissions granted in England (with a few exemptions) except for small sites will have to deliver at least 10% biodiversity net gain when the regulations come fully into force. Large scale or strategic BNG projects may be able to trade 'credits' with other projects that are unable to deliver BNG on-site, under certain circumstances.

Capture carbon in natural habitats

- 2.56 Healthy natural habitats and ecosystems absorb carbon, through plants that 'fix' carbon as part of their natural growth. Woodland habitats can provide a particularly effective ongoing carbon capture sink, especially as the trees begin to reach maturity after 5-10 years. Other habitats that provide good carbon capture are freshwater wetlands, which can be incorporated into sustainable drainage systems and river restoration/nature recovery schemes.
- 2.57 Where possible, and where this is compatible with overall biodiversity strategies, such habitats should be considered as part of a proposal's overall climate change approach and corresponding biodiversity net gain strategy.

Green Infrastructure

Ensure biodiversity resilience

- 2.58 As the climate changes, plants and animal species will have to adapt to the new conditions. Natural ecosystems are complex and interconnected, and this will have a number of effects, many of which cannot be anticipated fully:
 - Native species being unable to thrive in the new climate and dying off
 - The arrival of non-native species, which may disrupt local ecosystems.
 An example is invasive species of beetle or other insects such as Oak Processionary Moth that can destroy natives trees
 - Some native species becoming dominant, leading to a loss of biodiversity and poor natural ecosystems
- 2.59 When creating new habitats, or including trees or planting in new proposals, biodiversity resilience should be considered. This means choosing a mix of plants that are likely to be robust to changes, and avoiding monocultures that may be vulnerable to invasive species. Planting species chosen should also aim to reduce water consumption.





FIGURE 20: EXAMPLES OF GREEN INFRASTRUCTURE IN THE PUBLIC REALM (SHEFFIELD)









Provide green infrastructure throughout built environment

- 2.60 The inclusion of green infrastructure throughout the built environment has wider benefits relevant to climate change and environmental sustainability, that include:
 - Reduction in temperatures of spaces during hot weather, through shade and the evaporation cooling effect of trees and planting
 - More effective management of heavy rainfall events through absorption
 - Improvements in air quality
 - Biodiversity improvements and the potential to link habitats through networks of green infrastructure
- **2.61** Proposals should consider how to integrate green infrastructure throughout to maximise these effects.

FIGURE 21: EXAMPLES OF GREEN INFRASTRUCTURE IN DEVELOPMENT (MALMO, SWEDEN TOP & CENTRE, DERWENTHORPE BOTTOM)

Green Infrastructure

Further Reference

- **2.62** More detailed information on these topics can be found in the following guidance:
 - NHBC Biodiversity in new housing developments
 - Building with Nature
 - Natural England Green Infrastructure
 Guidance
 - Forest Research: The Urban Tree

 Manual
 - Healthy Streets for Surrey Design Guide
 - Surrey Sustainable Drainage Systems
 Guidance

MAJOR APPLICATIONS: DEMONSTRATING SUSTAINABILITY



Urban Greening Factor (UGF) as set by Natural England



DEFRA Biodiversity Net Gain Metric v4

2.65 All proposals should follow the principles

of sustainable drainage systems, by

absorbing and slowing down runoff

through permeable surfaces, before

allowing it to be filtered and infiltrate

Water

Water

- 2.63 Extreme weather events that cause heavy and sudden rainfall are likely to increase under conditions of climate change. Effective management of water flows through urban environments will be even more crucial, to protect homes and critical infrastructure and ensure the public realm remains usable.
- events will increase, climate change is likely to make overall water resources scarcer, especially in the south-east of England. This means that efficiency of water usage is essential for all new development.

Integrate Sustainable Drainage Systems (SuDS)

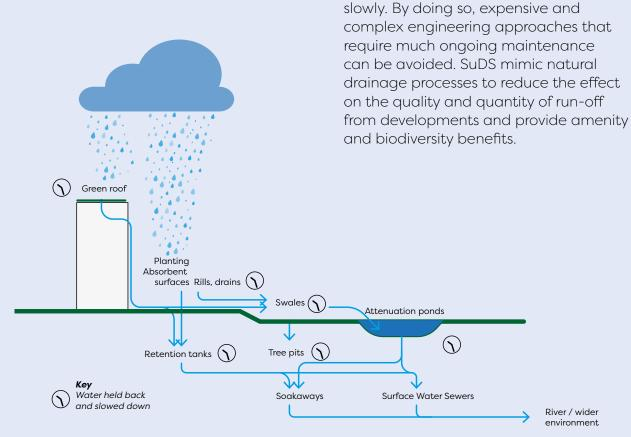


FIGURE 22: PRINCIPLES OF URBAN SUSTAINABLE DRAINAGE SYSTEMS



Water















2.66 SuDS are applicable to green-field development and to built-up areas. They can take many forms to adapt to their context, and can form an attractive part of the public realm and create new habitats for wildlife. Existing built-up areas can be adapted to improve their performance, through changes to the public realm or green roofs and walls. The use of rain gardens within built-up areas can provide an attractive and visible feature of a more natural surface water management chain.

FIGURE 23: EXAMPLES OF SUSTAINABLE DRAINAGE SYSTEMS IN BUILT UP AREAS (TOP ROW: MALMO, SWEDEN; UPTON, NORTHAMPTON, HAMMARBY, SWEDEN) (BOTTOM ROW: CAMBRIDGE; MALMO, SWEDEN; MALMO, SWEDEN; NEWPORT)

Water

Calculate your Urban Greening Factor

Permeable paving

Balconies with planting

Shared, drained gardens on internal podiums

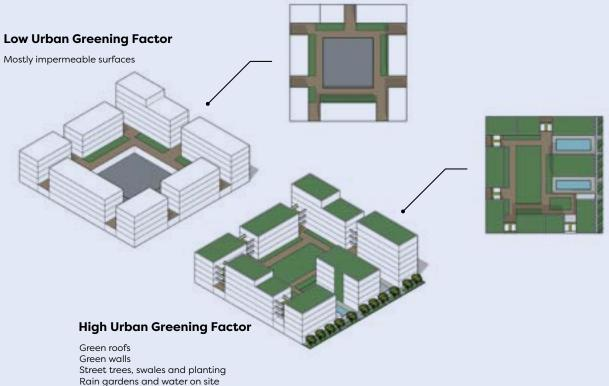


FIGURE 24: APPLYING THE URBAN GREENING FACTOR TO MAKE AN APARTMENT SCHEME MORE PERMEABLE FOR WATER

- tool endorsed by Natural England to help understand how permeable proposals are and helps design teams maximise green infrastructure and sustainable drainage systems throughout new development. It can provide multiple benefits, including amenity space, biodiversity net gain, green open spaces and improving air quality, as well as surface water management. It can also, when integrated with the design process, create an attractive and comfortable environment for everyone using the space.
- 2.68 The UGF (and similar tool Green Space Factor) have been adopted as part of the London Plan, with a recommendation to deliver a score of 0.4 on major residential developments, and 0.3 on commercial developments. Although it is not a formal policy requirement in Spelthorne, its use is encouraged as part of a holistic design process.

Water

Be efficient with water



FIGURE 25: HOME RAINWATER CAPTURE SYSTEMS



FIGURE 26: LARGE-SCALE WATER RECYCLING SCHEME (EDDINGTON, CAMBRIDGE)

- change is a reduction in overall rainfall in the south-east of England, an area already under water supply pressure.

 New residential development is strongly encouraged to demonstrate water efficiency measures in their design that limit piped water usage to 110 litres per day per resident.
- of water usage is within the home, and only a small proportion in the garden⁴. Water efficiency measures should concentrate on appliances, such as the toilet, showers, washing machines and dishwashers. Renovation and retrofit projects are often an opportunity to upgrade fixtures and fittings, and new build construction should fit low-flow and efficient appliances as standard.
- 2.71 Outdoors, the installation of water butts connected to downpipes, or more comprehensive rainwater recycling systems in larger schemes to provide 'grey' water for compatible uses should be considered

⁴At Home With Water, Energy Saving Trust (2013)

2.72 The public realm requires water for planting and street trees. Species that require less watering should be considered, balancing other needs set out earlier under Green Infrastructure.

Further Reference

2.73 More detailed information on these topics can be found in the following guidance:



Ciria: The SuDS Manual



<u>Urban Design London: Designing Rain</u> Gardens - A Practical Guide



<u>Mayor of London - Urban Greening</u> Factor SPG



Natural England - Urban Greening Factor and Green Infrastructure Framework



Surrey SuDS Guidance

MAJOR APPLICATIONS: DEMONSTRATING SUSTAINABILITY



Urban Greening Factor (UGF)



BREAAM (Water Efficiency Credits)

Space & Place Design

2.74 As the climate changes, extreme weather events are more likely to occur, along with the potential for extended heatwaves that will make being outdoors uncomfortable or even impossible for some groups. As well as buildings, our outdoor spaces will need to change to consider this future.

Keep spaces usable and enjoyable in hotter weather

- 2.75 Access to shade on streets and in spaces is an essential part of adapting our public realm to a hotter future. This can be accomplished through:
 - Natural approaches: e.g. street trees and planting
 - Temporary approaches: e.g. canopies, parasols and other shading in the public realm
 - Built form approaches: e.g. arcades and overhangs on building ground floors along streets, canopies on bus stops and covered seating areas
- infrastructure and appropriate materials in public and amenity spaces have been noted in other themes above. They can play multiple roles, including surface water management, areas for relaxation, gathering, children's play, space for exercise and recreation

Space & Place Design

- 2.77 Seating and access to drinking water is essential to ensure that groups who may be more vulnerable in the heat can continue to confidently use the public realm in hotter weather.
- 2.78 Frequent crossings along streets are essential, so that people can easily cross to the shadier side in hot weather. It is important to ensure that any unshaded areas are interspersed with areas of shade to break up longer periods in the sun.

Further Reference



Healthy Streets for Surrey Design Guide

MAJOR APPLICATIONS: DEMONSTRATING SUSTAINABILITY



WELL Certification

3.0 IN PRACTICE

3.1 This chapter sets out a series of examples of how the principles of the Core Themes can be successfully implemented in practice. The measures shown are not. illustrative and not exhaustive. There may be other appropriate ways of achieving the principles of the Core Themes, especially with the use of constantly improving technology.



The Neighbourhood

- a whole systems approach, with changes working together to achieve the overarching goal. A sustainable, low-carbon neighbourhood is one where most daily travel can be undertaken by walking, cycling or other active travel modes. Low or zero-carbon public transport is reliable, convenient and serves the places people want to go to. Regular destinations such as shops, schools and community facilities are near to people's homes, and there is sufficient
- density of people within their catchment to support them viably. Nature is strengthened and woven throughout, to ensure resilience in future climate change scenarios.
- 3.3 This section illustrates how climate change can be considered and designed for at a neighbourhood level, and is directly relevant for large-scale applications, and for strategic changes such as transport infrastructure and public open spaces.

	Homeowner Building extensions Self-build 1-2 new dwellings	Minor Development 3-10 dwellings or less than 1000m ² floorspace	Major Development More than 10 dwellings or more than 1000m ² floorspace
The Neighbourhood Creating sustainable places at larger scales			•
The Street Public realm, mixed-use and commercial developments		•	•
The Building Detailed design measures for efficient and resilient buildings		•	Yes for full/reserved matters applications



'The Neighbourhood'

People can move around safely and conveniently by walking, cycling and other active travel means, making seamless connections to public transport for longer journeys

Facilities are available locally and concentrated near public transport so they can be accessed widely without needing a car

Resilient green infrastructure is integrated throughout, providing water management, microclimate improvements and habitats for nature

Energy generation and distribution of cleanly-generated heat is considered and shared at a neighbourhood level

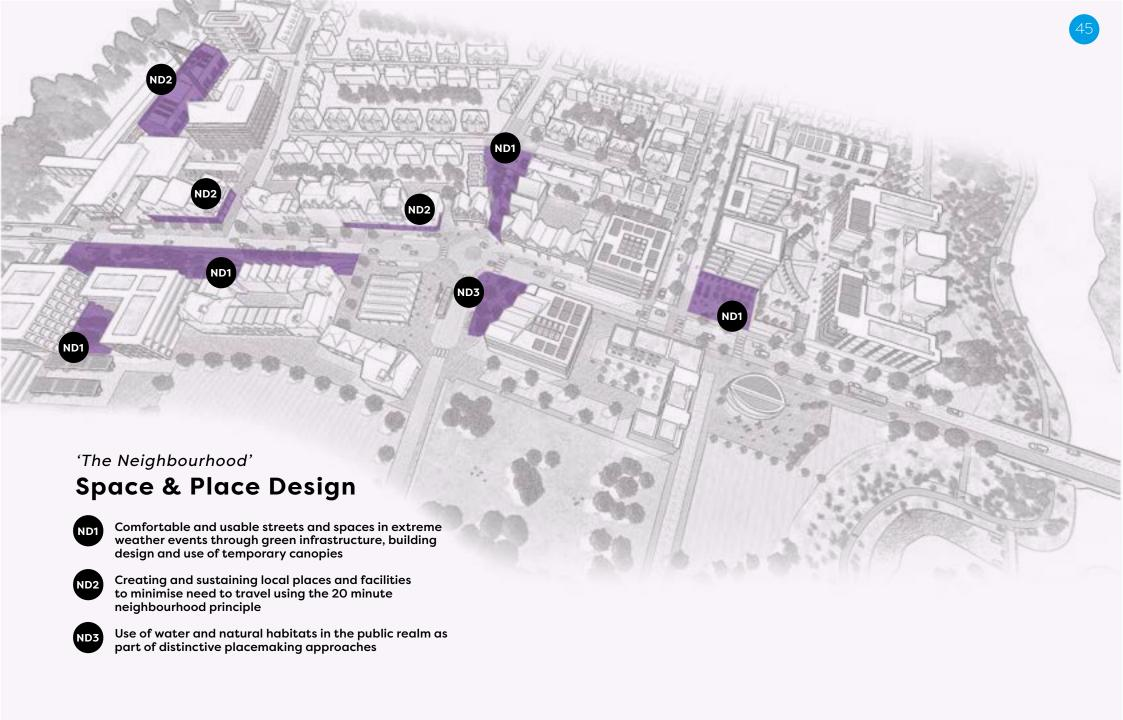












The Street

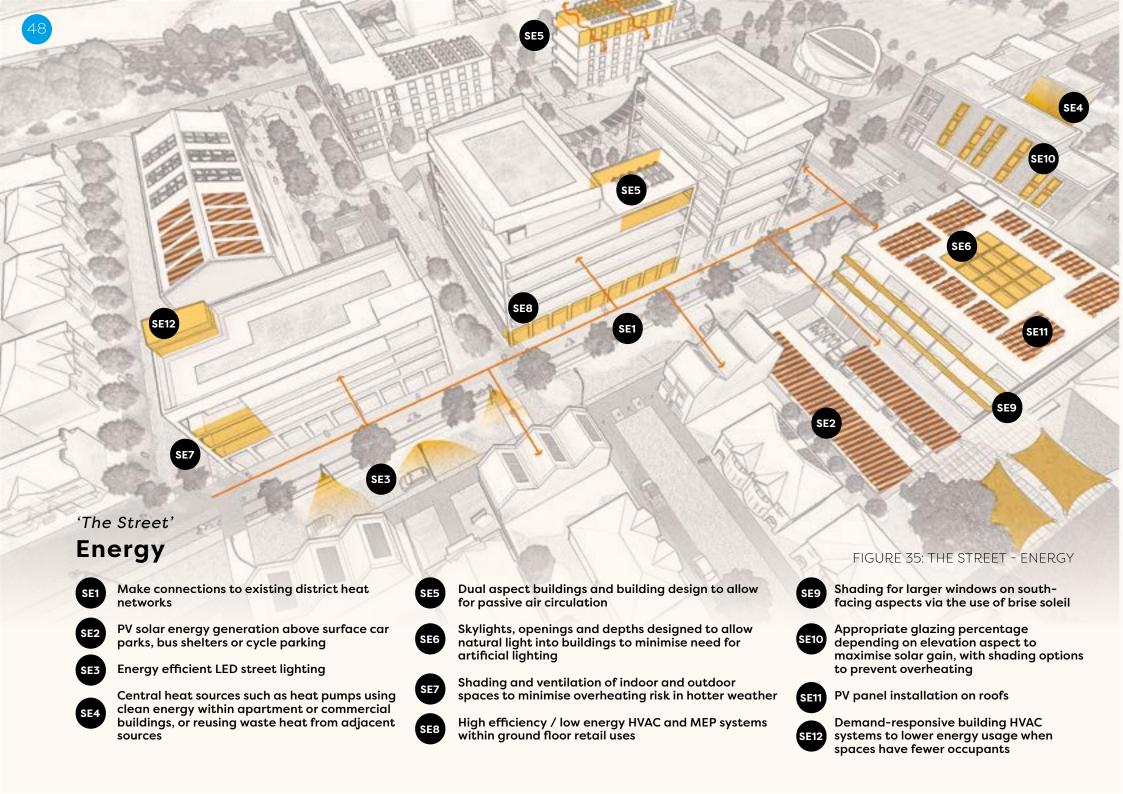
- 3.4 At a more detailed level, climate change will have practical implications for many types of development, and the weather conditions that streets and spaces will need to deal with, if our communities are to remain liveable and enjoyable into the future.
- 3.5 There are also major opportunities to deliver clean energy, be more efficient, and for our streets to be more walkable and friendly to active travel and sustainable modes.
- This section illustrates in practice measures in the public realm (e.g. on the street), and key features within larger developments such as a commercial office building or apartments.

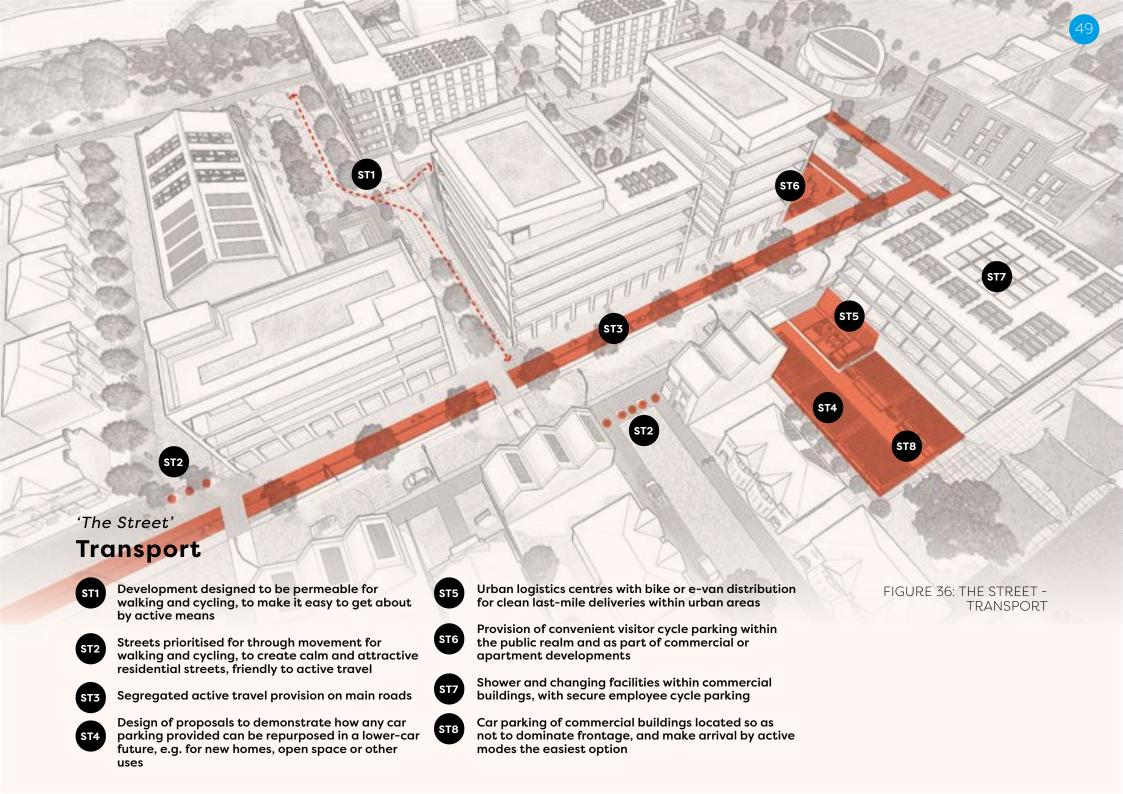
	Homeowner Building extensions Self-build 1-2 new dwellings	Minor Development 3-10 dwellings or less than 1000m ² floorspace	Major Development More than 10 dwellings or more than 1000m ² floorspace
The Neighbourhood Creating sustainable places at larger scales			
The Street Public realm, mixed-use and commercial developments			
The Building Detailed design measures for efficient and resilient buildings	•	•	Yes for full/reserved matters applications

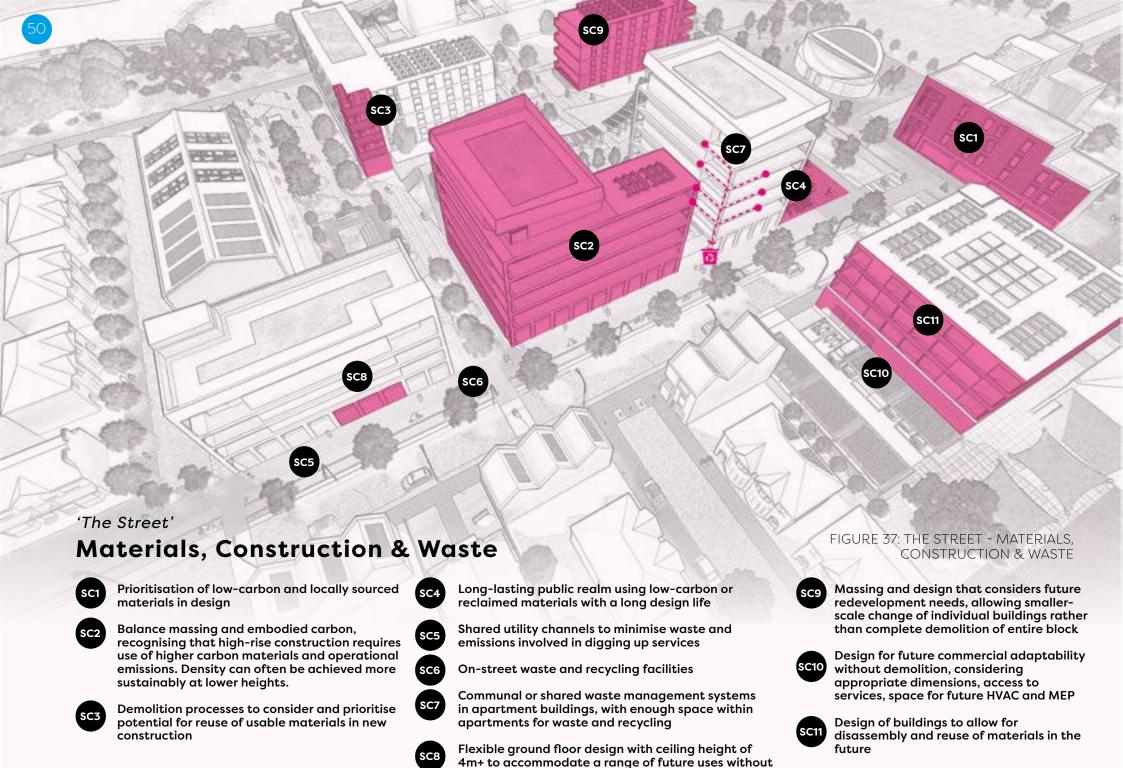


'The Street'

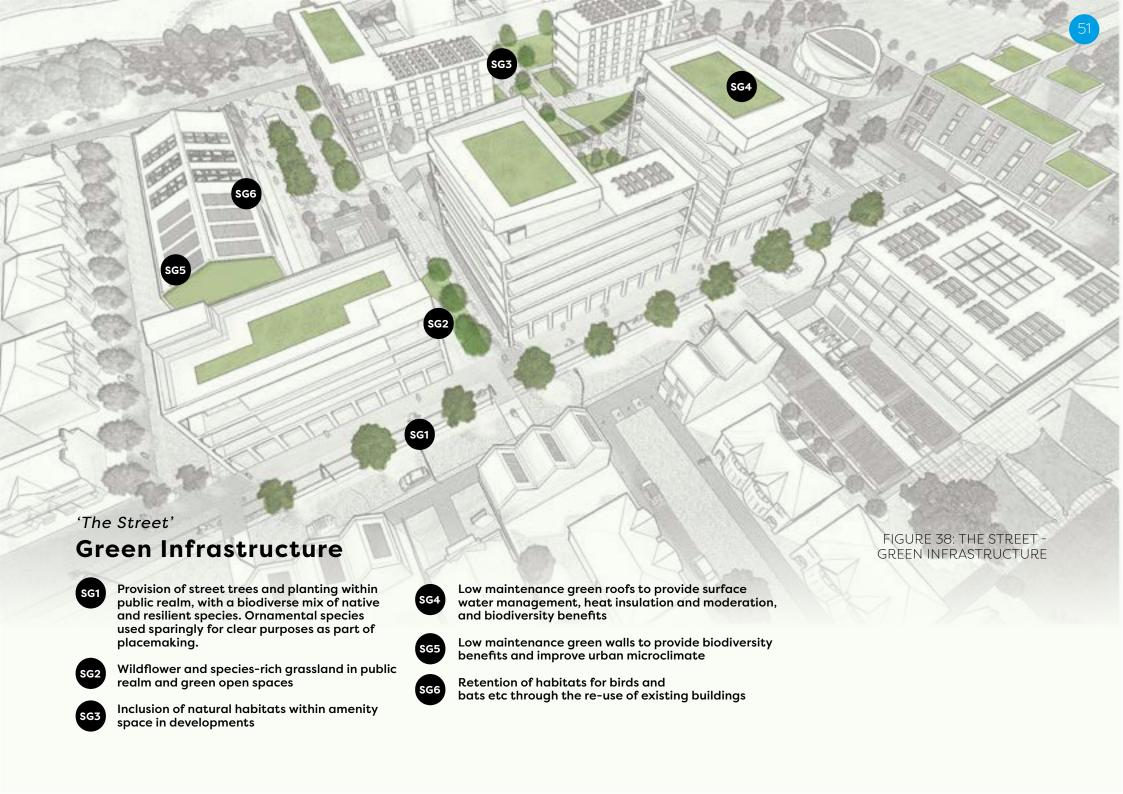
- Lifetime carbon calculations demonstrate the benefit of retention and refurbishment of existing buildings, especially those that can become key local landmarks and community assets
- 2 Natural light and ventilation, material choices and layout helps buildings reduce their energy needs in both cold and hot weather
- All streets and spaces integrate active travel, green infrastructure and water management and consider how to adapt to extreme weather events in the future

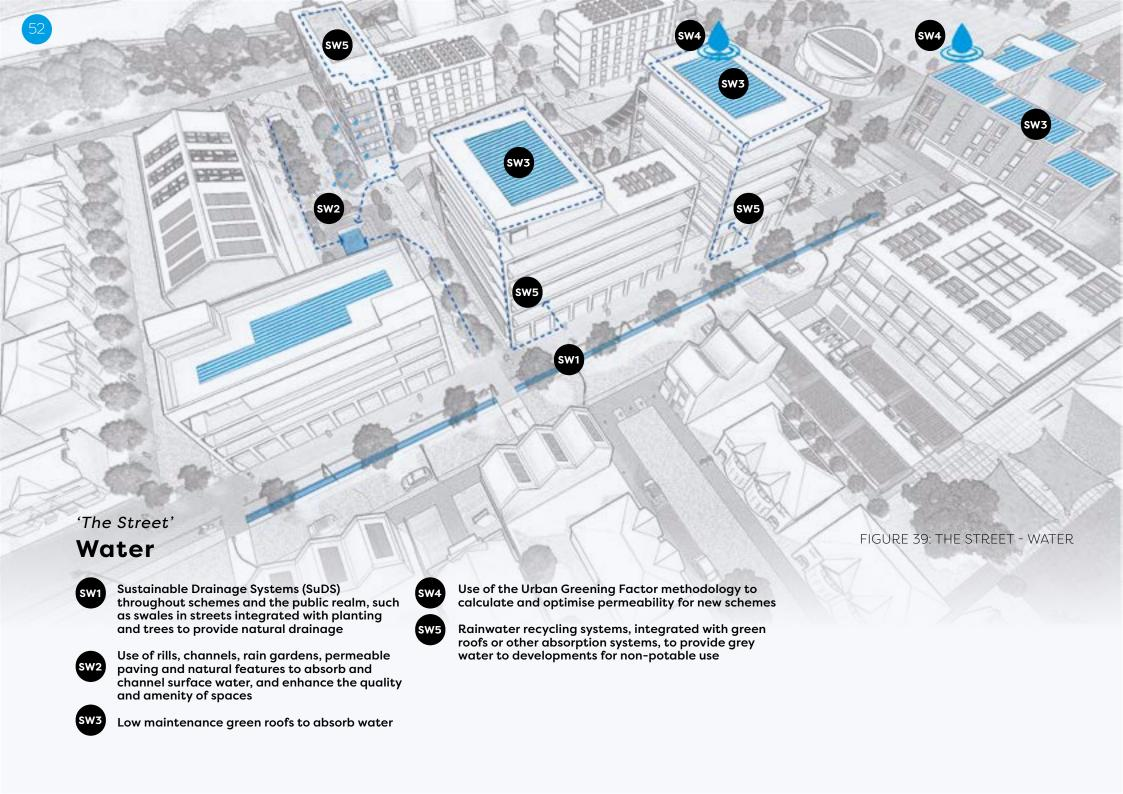


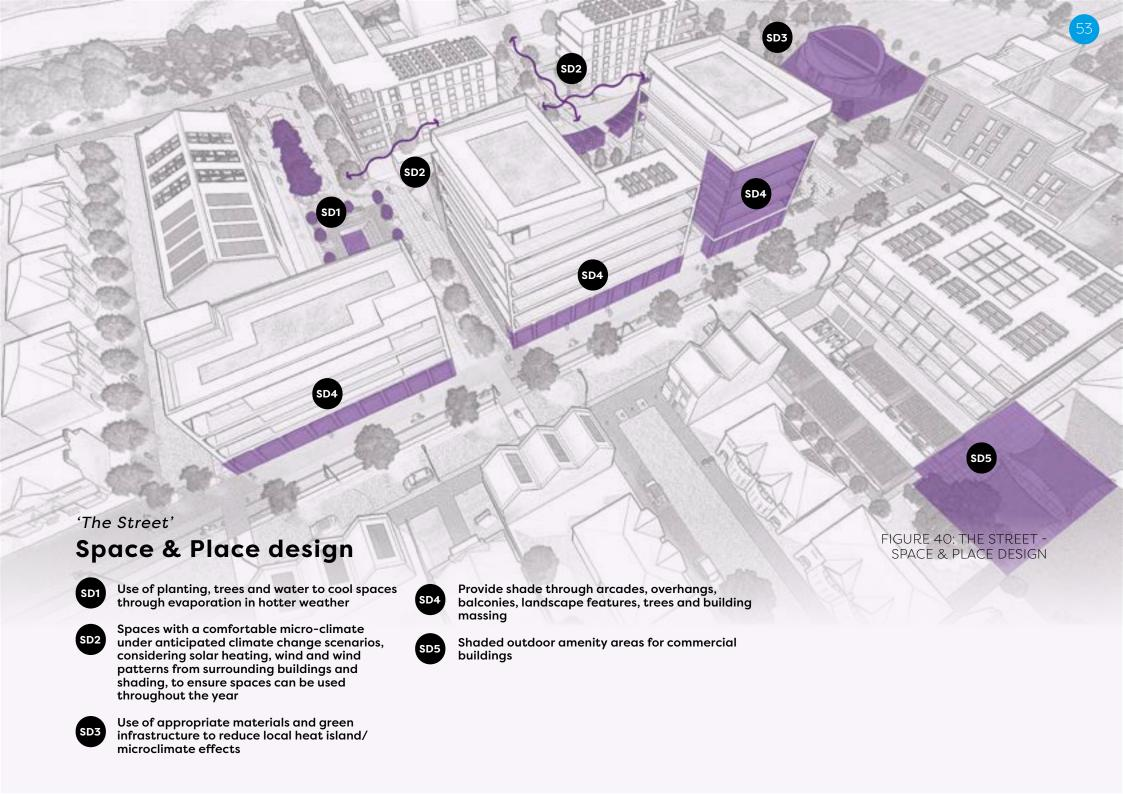




reconstruction







The Building

- the vast majority of existing houses in Spelthorne could be adapted to improve their energy efficiency and improve their resilience to future extreme weather conditions. Many of these improvements have a financial and quality of life benefit for homeowners. New homes should be constructed to the highest standards of efficiency and sustainability.
- 3.8 The in practice measures illustrated here are not exhaustive, but are intended to give an overview of potential measures that could be considered and incorporated as part of an extension or adaptation project on an existing home, or as a key part of the design of a new home.
- (an extension to an existing house and a new home), but many of the examples features are applicable to other types of building, such as commercial or apartment buildings. These include efficiency measures, water efficiency measures and resilient green infrastructure measures.

	Homeowner Building extensions Self-build 1-2 new dwellings	Minor Development 3-10 dwellings or less than 1000m ² floorspace	Major Development More than 10 dwellings or more than 1000m² floorspace
The Neighbourhood Creating sustainable places at larger scales			
The Street Public realm, mixed-use and commercial developments			
The Building Detailed design measures for efficient and resilient buildings			Yes for full/reserved matters applications



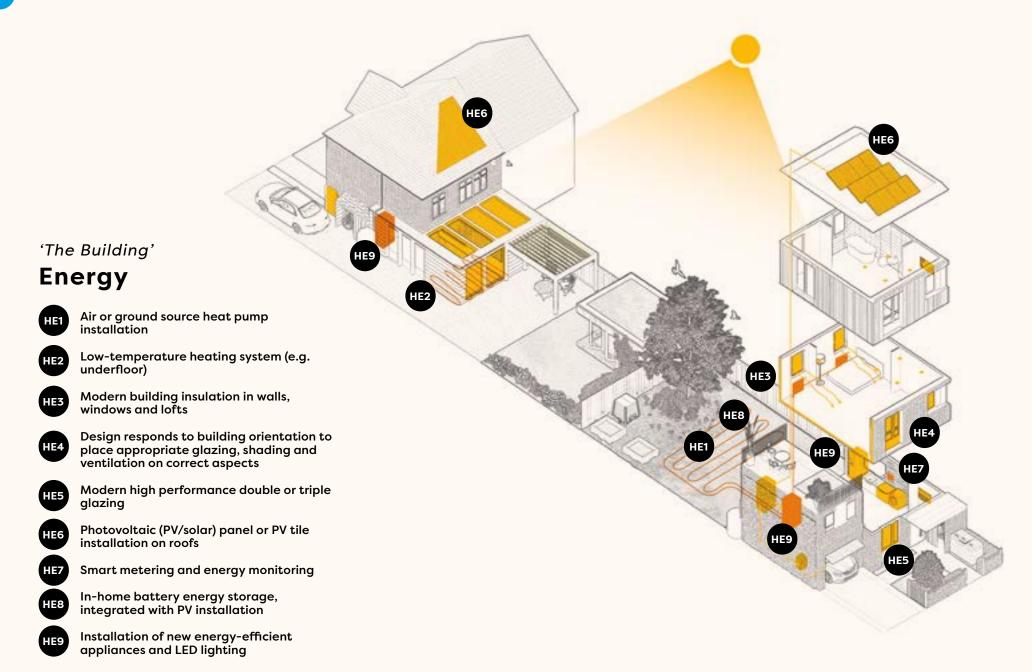




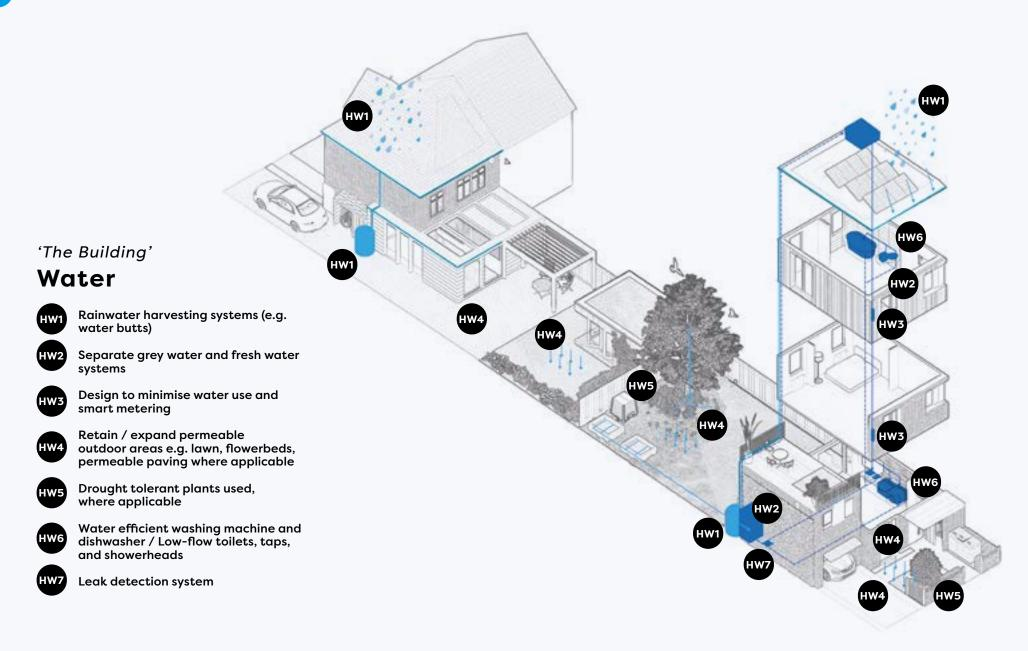
FIGURE 43: THE BUILDING - TRANSPORT

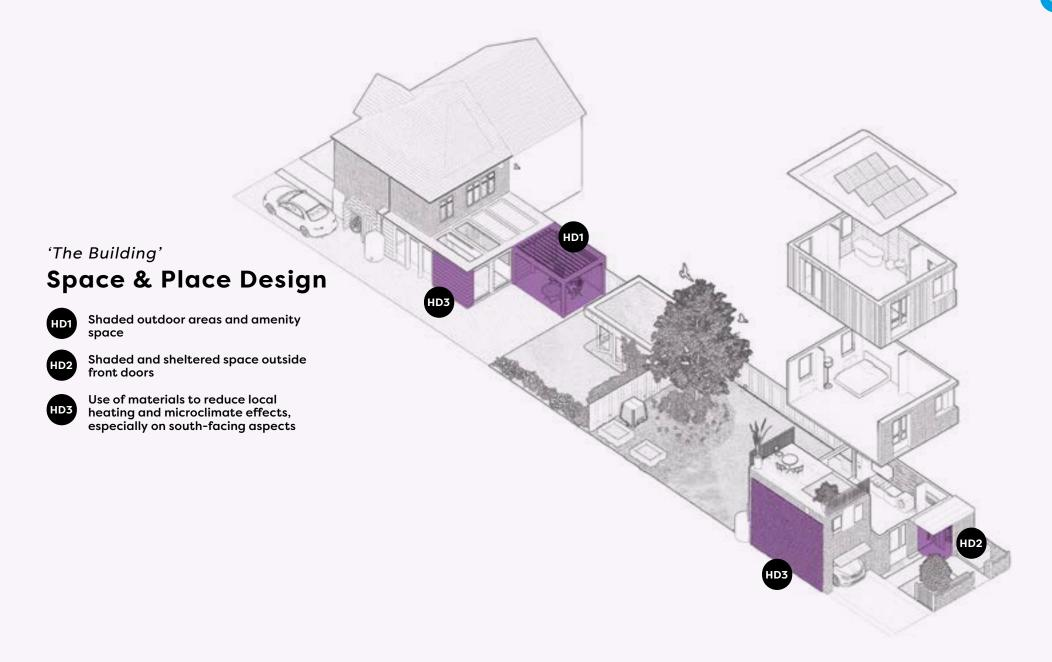












4.0 SUBMITTING YOUR APPLICATION



4.1 As part of your submitted application, you should complete the appropriate Climate Change Checklist to demonstrate how you have considered the core themes, and what measures you have implemented, depending on the type of application.

Using the checklists

- 4.2 There are three checklists available:
 - Homeowner applications: for extension or alteration works on an existing property. This checklist is also appropriate for proposals of 1-2 new or replacement dwellings.
 - **Minor applications:** for 3 to 10 homes or less than 1,000m² of commercial space
 - **Major applications:** for more than 10 homes or more than 1,000m² of commercial space.
- 4.3 The homeowner and minor applications checklists focus on whether measures set out in the 'In Practice' section of

- this guidance have been applied. This gives a good assessment of whether climate change mitigation and adaptation measures have been applied on schemes of this scale, and gives practical assistance to homeowners and applicants considering how to make their proposals more sustainable.
- 4.4 The major application checklist focuses on how applicants have considered and responded to the principles set out in the 'Core Themes' section of this guidance. It asks applicants where in their application they have provided key information that demonstrates how the principles have been addressed. This approach recognises that contexts will vary, and that it is more important to demonstrate how principles have been observed and considered by design teams than providing a prescriptive tick-list.
- 4.5 Bringing these aspects together into checklists, will aid the applicant in understanding what is required and will help speed up the assessment of a scheme's compliance with the SPD.

Additional documents required

- **4.6** For major applications, you will be expected to provide:
 - An Energy / Sustainability Statement

 setting out how you have met
 efficiency and clean energy targets at
 a scale that is appropriate to the type
 of development proposed.
 - A Construction and Waste
 Management Statement detailing
 how recycling and waste will be
 handled.
 - Utilities Statement detailing the required utility networks, their availability, and incorporated usage efficiency measures for the proposed development.
 - Drainage Strategy details of the incorporation of sustainable urban drainage (SuDs) into the proposal.
 - Travel Plan provide details of sustainable transport measures for new residents / employees / customers of the development, as relevant.
 - Green Infrastructure Strategy details of the existing and proposed

- landscaping incorporated into the proposal and how this has considered biodiversity, the public realm, climate resilience, as applicable.
- Design & Access Statement –
 this should include a section on
 sustainability and how this has
 factored into the design evolution
 and the accessibility of the proposed
 development.`
- 4.7 For the most up-to-date requirements for each planning application type, please refer to SBC's Local List of Information Requirements or the most recent validation list available: https://www.spelthorne.gov.uk/article/17678/Making-an-application

What to expect from SBC

- 4.8 Once you have prepared your planning application, completed the requisite documents (including the relevant climate change checklist) and submitted this to the Council, usually via the Planning Portal, the application will be validated. If the required plans, documents and the checklist are not included, then this may be requested from you prior to the validation of your planning application.
- 4.9 The consultation period will normally last 21 days and consultees / neighbours / statutory parties will assess and comment on the proposals. The planning officer and/or relevant consultees may contact you for additional details of climate change measures outlined within or omitted from the checklists and supporting statements. You are encouraged to complete the checklist as fully as possible, so that planning officers, consultees and others can quickly understand how the scheme has addressed climate change issues and where in the application documentation this is evidenced.



APPENDIX A CHECKLISTS

CHECKLIST 1:

Householder applications/extensions and Applications for 1-2 new dwellings

This checklist is required for all HOUSEHOLDER and 1-2 NEW OR REPLACEMENT DWELLINGS ONLY planning applications.

The purpose of the checklist is to ensure that every householder planning application gives due consideration to sustainability and climate change measures that should be incorporated into the scheme.

This checklist sets out all of the potential measures which could be included in your scheme. Please review all features present in the 'measures' column and tick the appropriate Yes, No or N/A as applicable, having consideration to:

- measures included above and below ground, including matters such as utilities;
- sustainable transport measures which could be incorporated as part of a home improvement project (e.g. bicycle storage, EV charging);
- matters relating to materials and building works.

Please submit the completed checklist with your planning application.

Adopted Core Strategy Policy	Policy promotes and/or requires:	Measures	the de	nsidere e propos velopm scheme No	sed ent	If YES, identify where in the planning application this information can be found e.g. Plans, supporting reports If NO or N/A, please state reasons
ENERGY						
SP7: Climate change and transport CC1: Renewable energy	Inclusion of renewables, energy conservation Where development exceeds 100m2* (e.g. for a complete new home) it is required to: Optimise design, layout and orientation to	HE1 Air / ground source heat pump installation HE2 Low-temperature heating (e.g. underfloor) HE3 Building insulation measures HE4 Consideration of building orientation, ventilation, windows and shading for both solar gain and cooling HE5 Double / triple glazing HE6 Installation of photovoltaic (solar) panels / tiles / 10% of energy demand from on-site renewables e.g. solar panels HE7 Install smart meter / energy monitoring				
	minimise energy usage. • At least 10% of the development energy's demand from on-site renewables (unless viability indicates otherwise)	HE9 Installation of new, energy efficient appliances e.g. boilers, lighting HE Other, please state				

Adopted Core Strategy Policy	Policy promotes and/or requires:	Measures	the de	nsidered e propos velopmo scheme No	sed ent	If YES, identify where in the planning application this information can be found e.g. Plans, supporting reports If NO or N/A, please state reasons
TRANSPOR	Г					
SP7: Climate change and transport	Development reduces the need to travel and encourages alternatives to car use.	 HT1 Accessible and secure bicycle storage HT2 Electric vehicle charging provision HT3 Space for home working to reduce commuting needs HT4 Dropped kerbs to retail level 				
CC2: Sustainable travel	Accessibility by non- car means	footway / cycleway HT Other, please state				
CC3: Parking provision	Secure cycle parking provision					
EN3: Air quality	Support non-car travel					

Adopted Core Strategy Policy	Policy promotes and/or requires:	Measures	the de	nsidered e propos velopm schemed No	sed ent	If YES, identify where in the planning application this information can be found e.g. Plans, supporting reports If NO or N/A, please state reasons
CONSTRUC	TION & WASTE					
EN1: Design of new development CC1: Renewable energy, energy conservation and sustainable construction	Incorporate provision for the storage of waste and recyclable materials Use of sustainable construction materials.	HC1 Low-carbon and/or recyclable construction materials HC2 Local construction materials HC3 Designed to be able to be adapted for needs in later life (e.g. ageing) HC4 Internal recycling storage with sufficient space HC5 External bin store with space for recycling and easy access for collection HC6 External space for composting HC Other, please state				

Adopted Core Strategy Policy	Policy promotes and/or requires:	Measures	the de	nsidered e propos velopmo scheme No	sed ent	If YES, identify where in the planning application this information can be found e.g. Plans, supporting reports If NO or N/A, please state reasons
GREEN INFI	RASTRUCTURE					
EN8: Protecting and improving the landscape & biodiversity SP6: Maintaining and improving the environment	New development contributes to an improvement in landscape & biodiversity and avoids harm to features of significance in the landscape/nature/ Development refused where there is a significant landscape impact or impact upon nature conservation Design and layout respects the local environment including the protection of sites	HG1 Bird boxes HG2 Bat boxes HG3 Bee bricks HG4 Hedgehog holes/highways through fences HG5 New and / or retained native species hedges and planting HG7 Green roof / walls HG Other, please state				
	of nature conservation value and landscape value. Improvement to poor quality environments within the urban area and Green Belt.					

Adopted Core Strategy Policy	Policy promotes and/or requires:	Measures	the de	ensidere e propos evelopm scheme	sed ent	If YES, identify where in the planning application this information can be found e.g. Plans, supporting reports If NO or N/A, please state reasons
WATER						
SP7: Climate change and transport	Promoting the efficient use and conservation of water resources Promoting measures to reduce flooding and risks from flooding	HW1 Rainwater harvesting systems e.g. water butts HW2 Separate grey water and sewerage systems HW3 Water use limits and smart metering HW4 Retain / expand permeable outdoor areas e.g. lawn, flowerbeds, permeable paving where applicable HW5 Drought tolerant plants used, where applicable HW6 Water-efficient appliances and fixings e.g. washing machine, taps HW7 Installation of leak detection system HW Other, please state				



Adopted Core Strategy Policy	Policy promotes and/or requires:	Measures	the de	nsidered e propos velopm scheme	sed ent	If YES, identify where in the planning application this information can be found e.g. Plans, supporting reports If NO or N/A, please state reasons
SPACE & PL	ACE DESIGN			1		
EN1: Design of new development	High standard of design for development including due regard to scale, proportions, building lines, materials and impacts on neighbouring property e.g. daylight impacts	HD1 Shaded outdoor areas and amenity space through building overhangs, trees / vegetation or other structures. HD2 Materials for natural cooling e.g. stone, natural materials, reflective roofs. HD Other, please state				
SP6: Maintaining and improving the environment	Ensure the design and layout incorporates principles of sustainable development, respects the environment of the area. Protect and enhance areas of existing environmental character and nature conservation Promote improvement of poor-quality environments.					

^{*}Core Strategy Policy CC1 (Renewable Energy) requires for specific measures to be achieved where your scheme / extension will create more than 100m2 of floorspace or the creation of 1+ new dwellings. Please provide additional information where this is required.



APPENDIX A CHECKLISTS

CHECKLIST 2:

Minor planning applications (3-10 dwellings, <1000m2, <1ha)

This checklist is required for all MINOR (3-10 DWELLINGS OR <1000m2 FLOORSPACE / 1HA SITE SIZE) planning applications.

The purpose of the checklist is to ensure that every householder planning application gives due consideration to sustainability and climate change measures that should be incorporated into the scheme.

This checklist sets out all of the potential measures which could be included in your scheme. Please review all features present in the 'measures' column and tick the appropriate Yes, No or N/A as applicable, having consideration to:

- measures included above and below ground, including matters such as utilities;
- sustainable transport measures which could be incorporated as part of a home improvement project (e.g. bicycle storage, EV charging);
- matters relating to materials and building works.

Please submit the completed checklist with your planning application.

Adopted Core Strategy Policy	Policy promotes and/or requires:	Measures	the de	nsidere e propo velopm scheme	sed ent	If YES, identify where in the planning application this information can be found e.g. Plans, supporting reports
			Yes	No	N/A	If NO or N/A, please state reasons
ENERGY						
SP7: Climate change and transport CC1: Renewable energy	Inclusion of renewables, energy conservation Development of more than 1 dwelling, and development exceeding 100m2 it is required to: Optimise design, layout and orientation to minimise energy usage. At least 10% of the development energy's demand from on-site renewables (unless viability indicates otherwise) Encouraging renewable energy equipment installation, sustainable construction materials, encouraging developments to attain high energy efficiency rates e.g. BREEAM 'very good'.	HE1 Air / ground source heat pump installation HE2 Low-temperature heating (e.g. underfloor) HE3 Building insulation measures HE4 Consideration of building orientation, ventilation, windows and shading for both solar gain and cooling HE5 Double / triple glazing HE6 Installation of photovoltaic (solar) panels / tiles / 10% of energy demand from on-site renewables e.g. solar panels HE7 Install smart meter / energy monitoring HE9 Installation of new, energy efficient appliances e.g. boilers, lighting SE1 Connections to existing district heat networks SE3 Energy efficient/LED street lighting SE4 Central heat sources (e.g. ground/air source heat pumps serving flat complex) SE5 Dual aspect buildings maximising natural light SE7 Design of buildings to allow for passive ventilation SE9 Shading provided to prevent overheating SE12 Demand responsive building systems E Other, please state				

Adopted Core Strategy Policy	Policy promotes and/or requires:	Measures	the de	nsidered e propos evelopme scheme	sed ent	If YES, identify where in the planning application this information can be found e.g. Plans, supporting reports If NO or N/A, please state reasons
TRANSPOR						state reasons
SP7: Climate change and transport CC2: Sustainable travel	Development reduces the need to travel and encourages alternatives to car use. Accessibility by non-car means	HT1 Accessible and secure bicycle storage HT2 Electric vehicle charging provision HT3 Space for home working to reduce commuting needs HT4 Dropped kerbs to retail level footway / cycleway ST1 Permeable developments to allow walking and cycling throughout				
CC3: Parking provision	Secure cycle parking provision	ST3 Segregated lane provision (car/bike/pedestrian) on roads ST7 Shower/change facilities for employees in commercial developments T Other, please state				
EN3: Air quality	Support non-car travel					

Adopted Core Strategy Policy	Policy promotes and/or requires:	Measures	the de	nsidered e propos velopmo scheme	sed ent	If YES, identify where in the planning application this information can be found e.g. Plans, supporting reports
			Yes	No	N/A	If NO or N/A, please state reasons
CONSTRUCT	TION & WASTE					
EN1: Design of new development CC1: Renewable energy, energy conservation and sustainable construction	Incorporate provision for the storage of waste and recyclable materials Use of sustainable construction materials.	HC1 Low-carbon and/or recyclable construction materials HC2 Local construction materials HC3 Designed to be able to be adapted for needs in later life (e.g. ageing) HC4 Internal recycling storage with sufficient space HC5 External bin store with space for recycling and easy access for collection HC6 External space for composting SC1 Demolition to prioritise re-use of materials SC2 Use of long-lasting materials especially for public realm/facilities e.g. boundary treatments SC3 Shared utility channels SC4 Consideration of future repurposing or use of buildings allowing for adaptability e.g. generous ground floor ceiling heights SC5 Separate facilities for Waste Recycling - enough internal space, convenient access for collection SC10 Design for future commercial adaptability without demolition C Other, please state				

Adopted Core Strategy Policy	Policy promotes and/or requires:	Measures	the de	nsidered e propos evelopme scheme	sed ent	If YES, identify where in the planning application this information can be found e.g. Plans, supporting reports If NO or N/A, please state reasons
GREEN INFR EN8: Protecting and improving the landscape & biodiversity	New development contributes to an improvement in landscape & biodiversity and avoids harm to features of significance in the landscape/nature/ Development refused where there is a significant landscape impact or impact upon nature conservation	HG1 Bird boxes HG2 Bat boxes HG3 Bee bricks HG4 Hedgehog holes/highways through fences HG5 New and / or retained native species hedges and planting HG7 Green roof / walls HG Other, please state SG1 Street trees and planting in public areas including native plants				
SP6: Maintaining and improving the environment	Design and layout respects the local environment including the protection of sites of nature conservation value and landscape value. Improvement to poor quality environments within the urban area and Green Belt.	G Other, please state				

Adopted Core Strategy Policy	Policy promotes and/or requires:	Measures	the de	nsidered e propos velopmo scheme	sed ent ?	If YES, identify where in the planning application this information can be found e.g. Plans, supporting reports If NO or N/A, please
			Yes	No	N/A	state reasons
WATER						
SP7: Climate change and transport	Promoting the efficient use and conservation of water resources Promoting measures to reduce flooding and risks from flooding	HW1 Rainwater harvesting systems e.g. water butts HW2 Separate grey water and sewerage systems HW3 Water use limits and smart metering HW4 Retain / expand permeable outdoor areas e.g. lawn, flowerbeds, permeable paving where applicable HW5 Drought tolerant plants used, where applicable HW6 Water-efficient appliances and fixings e.g. washing machine, taps HW7 Installation of leak detection system SW1 Use of Sustainable Urban Drainage Systems in public areas, integrated with planting W Other, please state				

SPACE & PLACE DESIGN EN1: Design of new development of design for development including due regard to scale, proportions, building lines, materials and impacts on neighbouring property e.g. daylight impacts SP6: Maintaining and improving the environment of the area. Protect and enhance areas of existing environmental character and nature conservation SP6: Space & PLACE DESIGN HD1 Shaded outdoor areas and amenity space through building overhangs, trees / vegetation or other structures. HD2 Materials for natural cooling e.g. stone, natural materials, reflective roofs. SD1 Use of planting, trees and water to cool spaces through evaporation in hotter weather SD2 Spaces with a comfortable micro-climate under anticipated climate change scenarios, considering solar heating, wind and wind patterns from surrounding buildings and shading, to ensure spaces can be used throughout the year SD3 Use of appropriate materials and green infrastructure to reduce local heat island/microclimate effects SD4 Provide shade through arcades, overhangs, balconies, landscape features, trees and building massing SD5 Shaded outdoor areas and amenity space through space through suiding overhangs, trees / vegetation or other structures. HD2 Materials for natural cooling e.g. stone, natural materials, reflective roofs. SD1 Use of planting, trees and water to cool spaces through arcade climate change scenarios, considering solar heating, wind and wind patterns from surrounding buildings and shading, to ensure spaces can be used throughout the year SD3 Use of appropriate materials and green infrastructure to reduce local heat island/microclimate effects SD4 Provide shade through arcades, overhangs, balconies, landscape features, trees and building massing SD5 Shaded outdoor amenity areas for commercial buildings	Adopted Core Strategy Policy	Policy promotes and/or requires:	Measures	the de	ensidered e propos evelopme scheme	sed ent ?	If YES, identify where in the planning application this information can be found e.g. Plans, supporting reports If NO or N/A, please
EN1: Design of new development of design for development including due regard to scale, proportions, building lines, materials and impacts on neighbouring property e.g. daylight impacts SP6: Maintaining and improving the environment of the area. Protect and enhance areas of existing environmental character and nature conservation HD1 Shaded outdoor areas and amenity space through building overhangs, trees / vegetation or other structures. HD2 Materials for natural cooling e.g. stone, natural materials, reflective roofs. SD1 Use of planting, trees and water to cool spaces through evaporation in hotter weather SD2 Spaces with a comfortable microclimate under anticipated climate change scenarios, considering solar heating, wind and wind patterns from surrounding buildings and shading, to ensure spaces can be used throughout the year SD3 Use of planting, trees and water to cool spaces through evaporation in hotter weather SD2 Spaces with a comfortable microclimate under anticipated climate change scenarios, considering solar heating, wind and wind patterns from surrounding buildings and shading, to ensure spaces can be used throughout the year SD3 Use of planting, trees and water to cool spaces through evaporation in hotter weather SD2 Spaces with a comfortable microclimate under anticipated climate change scenarios, considering solar heating, wind and wind patterns from surrounding buildings and shading, to ensure spaces can be used throughout the year SD3 Use of planting, trees and water to cool spaces through evaporation in hotter weather SD2 Spaces with a comfortable microclimate under anticipated climate change scenarios, considering solar heating, wind and wind patterns from surrounding buildings and shading, to ensure spaces can be used through arcades, overhangs, balconies, landscape features, trees and building massing SD5 Shaded outdoor amenity areas for commercial buildings				Yes	No	N/A	state reasons
of new development of design for development of design for development of development of design for development including due regard to scale, proportions, building lines, materials and impacts on neighbouring property e.g. daylight impacts SP6: Maintaining and improving the environment Ensure the design and layout incorporates principles of sustainable development, respects the environment of the area. Protect and enhance areas of existing environmental character and nature conservation of design for development including building overhangs, trees / vegetation or other structures. HD2 Materials for natural cooling e.g. stone, natural materials, reflective roofs. SD1 Use of planting, trees and water to cool spaces through evaporation in hotter weather SD2 Spaces with a comfortable microclimate under anticipated climate change scenarios, considering solar heating, wind and wind patterns from surrounding buildings and shading, to ensure spaces can be used throughout the year SD3 Use of appropriate materials and green infrastructure to reduce local heat island/microclimate effects SD4 Provide shade through arcades, overhangs, balconies, landscape features, trees and building massing SD5 Shaded outdoor amenity areas for commercial buildings	SPACE & PL	ACE DESIGN					
Continercial ballatings	EN1: Design of new development SP6: Maintaining and improving	High standard of design for development including due regard to scale, proportions, building lines, materials and impacts on neighbouring property e.g. daylight impacts Ensure the design and layout incorporates principles of sustainable development, respects the environment of the area. Protect and enhance areas of existing environmental character and nature	space through building overhangs, trees / vegetation or other structures. HD2 Materials for natural cooling e.g. stone, natural materials, reflective roofs. SD1 Use of planting, trees and water to cool spaces through evaporation in hotter weather SD2 Spaces with a comfortable microclimate under anticipated climate change scenarios, considering solar heating, wind and wind patterns from surrounding buildings and shading, to ensure spaces can be used throughout the year SD3 Use of appropriate materials and green infrastructure to reduce local heat island/microclimate effects SD4 Provide shade through arcades, overhangs, balconies, landscape features, trees and building massing SD5 Shaded outdoor amenity areas for				
of poor-quality environments.		Promote improvement of poor-quality	MiD Other, please state				



APPENDIX A CHECKLISTS

CHECKLIST 3:

Major planning applications (>10 dwellings or >1000m2 floorspace)

This checklist is required for all MAJOR planning applications. These are classed as developments involving more than 10 dwellings, or the creation of more than 1000m2 floorspace, or sites of more than 1 hectare in size.

The purpose of this checklist/form is to ensure that all major planning applications give due consideration to sustainability and climate change measures that should be incorporated into the scheme wherever possible. During early design stages, thought should be given to achieving high levels of energy efficiency and how the design will be resilient to changes in the climate.

This checklist sets out Spelthorne Borough Council's policies and the principles and measures which could be applied to comply with them. Please review all features present in the scheme design in the 'measures' column and tick the appropriate Yes, No or N/A as applicable, providing a justification and indication of where in the supporting documents this is evidenced, in the final column. Technical documents submitted with the planning application which may provide additional details relating to sustainability and climate change measures could include, but are not limited to, the following:

- Energy Statement and/or Sustainability Statement
- Design & Access Statement
- Landscape Design Statement / Green Infrastructure Strategy
- Utilities Statement
- Drainage Strategy
- Travel Plan
- Environmental Statement (climate change chapter), where required
- Construction and Waste Management Plan

Please submit the completed checklist with your planning application.

Major planning applications (>10 dwellings or >1000m2 floorspace)

Adopted Core Strategy Policy	Policy promotes and/or requires:	Principles outlined in the SPD Core Themes	How has this been considered in the planning application? Where a principle has not been considered, please provide reasoning / justification here. The detail provided for specific principles will vary between outline and full planning / reserved matters applications, but in all cases the incorporation of measures should be examined during the early stages of the design process and information provided within the planning application submission at the outset.
ENERGY			
SP7: Climate change and	Inclusion of renewables, energy	Following the Energy Hierarchy by a) Using less energy	Have you considered this? Yes / No / N/A Where in the planning application has this been
transport	conservation	b) Using local energy resources and connecting to existing heat networks	outlined?
		c) Generating and storing renewable energy on the site. All major applications must generate at least 10% of demand from onsite renewables	
CC1: Renewable energy	Where development exceeds 100m2 it is required to: Optimise design, layout and orientation to minimise energy usage. At least 10% of the development energy's demand from on-site renewables (unless viability indicates otherwise)	Retrofitting existing buildings Designing buildings to be passively cooled Designing buildings to be lit naturally Designing buildings to need minimal heating Generating renewable energy on site Storing renewable energy on site Achieving BREEAM or other appropriate accreditation or building efficiency standard Ongoing data monitoring or building management measures (e.g. smart metering, active heating/cooling management systems) Other, please state.	Other provision:

<u>Major</u> planning applications (>10 dwellings or >1000m2 floorspace)

Adopted Core Strategy Policy	Policy promotes and/or requires:	Principles outlined in the SPD Core Themes	How has this been considered in the planning application? Where a principle has not been considered, please provide reasoning / justification here. The detail provided for specific principles will vary between outline and full planning / reserved matters applications, but in all cases the incorporation of measures should be examined during the early stages of the design process and information provided within the planning application submission at the outset.
TRANSPOR	Γ		
SP7: Climate	Development reduces	Following the Travel Hierarchy by	Have you considered this? Yes / No / N/A
change and transport	the need to travel and encourages	a) Avoiding the need to travel	Where in the planning application has this been
010110010	alternatives to car use.	b) Shifting to modes with lower emissions	outlined?
	Supporting measures to enhance and manage Staines' role	c) Improving energy efficiency and reducing carbon emissions of travel modes	
	as a public transport interchange.	Encouraging travel by modes in the following order:	
CC2: Sustainable	Accessibility by non-car	1) Walking	
travel	means	2) Cycling and other forms of active travel3) Public transport	
		4) Car clubs, taxis and car sharing	Other provision:
CC3: Parking	Secure cycle parking	5) Private vehicles	
provision	provision	Designing for direct walking routes to support active travel and prioritising public transport	
		Locating development to support sustainable travel	
EN3: Air quality	Support non-car travel	Providing suitable infrastructure for sustainable transport	
		Travel planning and sustainable transport subsidy / contributions	
		Other, please state.	

Major planning applications (>10 dwellings or >1000m2 floorspace)

Adopted Core Strategy Policy	Policy promotes and/or requires:	Principles outlined in the SPD Core Themes	How has this been considered in the planning application? Where a principle has not been considered, please provide reasoning / justification here. The detail provided for specific principles will vary between outline and full planning / reserved matters applications, but in all cases the incorporation of measures should be examined during the early stages of the design process and information provided within the planning application submission at the outset.
CONSTRUCE EN1: Design of new development CC1: Renewable energy, energy conservation and sustainable construction	Incorporate provision for the storage of waste and recyclable materials Use of sustainable construction materials.	Assessment of whole life carbon as part of design Following the construction hierarchy by: a) Using less, through reuse of buildings, avoiding unnecessary construction or building efficiently b) Using low carbon or recycled materials c) Offsetting of residual embodied carbon emissions Choosing appropriate materials for: a) Hot weather events so as to mitigate overheating b) Permeable materials for public realm to absorb surface water Construction waste management plans which recycle and retain materials on site, where possible Other, please state.	Have you considered this? Yes / No / N/A Where in the planning application has this been outlined? Other provision:

<u>Major</u> planning applications (>10 dwellings or >1000m2 floorspace)

Adopted Core Strategy Policy	Policy promotes and/or requires:	Principles outlined in the SPD Core Themes	How has this been considered in the planning application? Where a principle has not been considered, please provide reasoning / justification here. The detail provided for specific principles will vary between outline and full planning / reserved matters applications, but in all cases the incorporation of measures should be examined during the early stages of the design process and information provided within the planning application submission at the outset.
GREEN INFF	RASTRUCTURE		
EN8: Protecting and improving the landscape & biodiversity	New development contributes to an improvement in landscape & biodiversity and avoids harm to features of significance in the landscape/nature/ Development refused where there is a significant landscape impact or impact upon nature conservation	Creation / retention of natural habitats which can capture carbon e.g. woodlands, wetlands. Consideration of biodiversity resilience as part of all green infrastructure Provision of and connectivity of green infrastructure throughout the development scheme Use of street trees, swales, verges, other GI to provide urban habitat links Other, please state.	Have you considered this? Yes / No / N/A Where in the planning application has this been outlined?
SP6: Maintaining and improving the environment	Design and layout respects the local environment including the protection of sites of nature conservation value and landscape value. Improvement to poor quality environments within the urban area and Green Belt.		Other provision:

Major planning applications (>10 dwellings or >1000m2 floorspace)

Adopted Core Strategy Policy	Policy promotes and/or requires:	Principles outlined in the SPD Core Themes	How has this been considered in the planning application? Where a principle has not been considered, please provide reasoning / justification here. The detail provided for specific principles will vary between outline and full planning / reserved matters applications, but in all cases the incorporation of measures should be examined during the early stages of the design process and information provided within the planning application submission at the outset.
SP7: Climate change and transport	Promoting the efficient use and conservation of water resources Promoting measures to reduce flooding and risks from flooding	Sustainable Drainage Systems integrated within streets, public spaces and throughout schemes Calculation of Urban Greening Factor and consideration of how it has been maximised Water efficiency measures, water use targets and water meters across new development schemes. Rainwater / 'greywater' capture and re-use recycling schemes Other, please state.	Have you considered this? Yes / No / N/A Where in the planning application has this been outlined? Other provision:

<u>Major</u> planning applications (>10 dwellings or >1000m2 floorspace)

Adopted Core Strategy Policy	Policy promotes and/or requires:	Principles outlined in the SPD Core Themes	How has this been considered in the planning application? Where a principle has not been considered, please provide reasoning / justification here. The detail provided for specific principles will vary between outline and full planning / reserved matters applications, but in all cases the incorporation of measures should be examined during the early stages of the design process and information provided within the planning application submission at the outset.
SPACE & PL	ACE DESIGN		
EN1: Design of new development	High standard of design for development including due regard to scale, proportions, building lines, materials and impacts on neighbouring property e.g. daylight impacts	Design and layout of public and private spaces to mitigate effect of extreme heat events Use of high quality materials for assisting with temperature regulation/ future adaptability as a result of the effects of climate change Creation of water and natural habitats within public areas of open space to create distinctive places for people to visit	Have you considered this? Yes / No / N/A Where in the planning application has this been outlined?
SP6: Maintaining and improving the environment	Ensure the design and layout incorporates principles of sustainable development, respects the environment of the area. Protect and enhance areas of existing environmental character and nature conservation Promote improvement of poor-quality environments.	Other, please state.	Other provision:







